This is to certify that these minutes were approve by the Hamblen County

Legislative Body on

q 60

sh.

Howard Shipley, Chairman

Penny Petty, Hamplen County Clerk

**Be It Remembered** that the Legislative Body for Hamblen County, Tennessee met at its regular meeting on January 24, 2018 at 5:00 p.m. in the Hamblen County Courtroom with the Honorable Howard Shipley presiding.

The Legislative Body was opened by Sheriff Esco Jarnagin. Invocation was given by Ben Shoun, Lead Pastor Arrowhead Church. The Pledge of Allegiance was led by Commissioner Taylor Ward. Upon roll call the following members were present:

J. Stepp	Present		Silve Star		
T. Horner	Present	T. Ward	Present		
C. Cutshaw	Present	W. NeSmith	Present		
R. Debord	Present	VChairT. Goins	Present		
e kan	South and the provided in the second se	T. Doty	Present		
J. Akard	Present	L. Jarvis	Present		
	a jezy zach	Chair H. Shipley	Present		
S. Long	Present				
Roll Call	Quorum: 8	Present Voters: 12	8 YES Neede		

### Nominations and Appointments

Motion by Doe Jarvis, seconded by Randy DeBord to the appointments to the

Hamblen County Agriculture Committee.

Commissioner – Wayne NeSmith – completing term of Larry Carter who is no longer on the commission – term 1/1/18 - 12/31/19 - eligible for two more terms after completing this one.

Farm Man - Civil District 2 – Phil Austin – completing term of Jason Martin who is moving out of the county – term 1/1/18 - 12/31/19 – eligible for two more terms after completing this one.

Commissioner – Thomas Doty - first term – 1/1/19 - 12/31/20 – replacing Johnny Walker whose term expired 12/31/18 and is no longer on the commission. Eligible for two more terms after completing this one.

Re-appointment for second term

Farm Man – Civil District 4 - Rodney Cobble – term - 1/1/19 – 12/31/20

Re-appointment for third and final term

Farm Woman – Civil District 3 – Jane Dean – term  $\frac{1}{1/1/19}$  – 12/31/20

Continuing to serve as volunteers on the committee - no action needed

Commissioner – Howard Shipley – 1/1/18 - 12/31/19 – second term

Farm Woman – Civil District 5 – Peggy Howell – 1/1/18 – 12/31/19 – second term

All in Favor say I

Jeff Akard	Doe Jarvis
Chris Cutshaw	Scotty Long
Randy DeBord	Wayne NeSmith
Thomas Doty	Jim Stepp
Tim Goins	Howard Shipley
Tim Horner	Taylor Ward

Absent

Bobby Haun Joe Huntsman

Motion Passed.



### Hamblen County

511 West Second North Street – Courthouse Room 204 Morristown, TN 37814 office: (423) 586-6111 hamblen.tennessee.edu January 3, 2019

Request this be put on January 2019 commission agenda

### To: Hamblen County Commission

Below are appointments to the Hamblen County Agriculture Committee. These changes will be effective January 1, 2019.

#### New appointees

Commissioner – Wayne NeSmith – completing term of Larry Carter who is no longer on the commission – term 1/1/18 - 12/31/19 - eligible for two more terms after completing this one.

Farm Man - Civil District 2 – Phil Austin – completing term of Jason Martin who is moving out of the county – term 1/1/18 - 12/31/19 – eligible for two more terms after completing this one.

Commissioner – Thomas Doty - first term – 1/1/19 + 12/31/20 – replacing Johnny Walker whose term expired 12/31/18 and is no longer on the commission. Eligible for two more terms after completing this one.

#### **Re-appointment for second term**

Farm Man - Civil District 4 - Rodney Cobble - term - 1/1/19 - 12/31/20

Re-appointment for third and final term

Farm Woman – Civil District 3 – Jane Dean – term + 1/1/19 – 12/31/20

Continuing to serve as volunteers on the committee - no action needed

Commissioner – Howard Shipley – 1/1/18 - 12/31/19 – second term

Farm Woman – Civil District 5 – Peggy Howell – 1/1/18 –12/31/19 – second term

The make-up of the Ag committee is spelled out by state statute -49-50-104.

Thanks for your support.

Sincerely,

Jannie Bedwell

Mannie Bedwell

Extension Agent - Adult Agriculture, Community Economic Development and County Director

University of Tennessee Extension - Hamblen County Office

AGITENNESSEE.EDU Real. Life Solutions.

Return to Regular Calendar

## Lowland Waste Solutions, LLC Request- Class III Landfill

• Motion by Doe Jarvis, seconded by Tim Goins to approve the request for Lowland Waste Solutions, LLC request to operate Class III Landfill.

J. Stepp	YES		
T. Horner	YES	T. Ward	YES
C. Cutshaw	YES	W. NeSmith	YES
R. Debord	YES	VChairT. Goins	(2) YES
e. Hann	Arsent	T. Doty	YES
J. Akard	YES	L. Jarvis	(M) YES
	469.201	Chair H. Shipley	YES
S. Long	YES		
<b>4.a</b> .	Passed (12 YES - 0 I	NO - O ABS - 3 Absent)	Majority Vo

## Consent Calendar Items

Motion by Jim Stepp, seconded by Thomas Doty to approve

the consent calendar items.

J. Stepp	(M) YES		ânsen (		
T. Horner	YES	T. Ward	YES		
C. Cutshaw	YES	W. NeSmith	YES		
R. Debord	YES	VChairT. Goins	YES		
	A BAS ENTRA	T. Doty	(2) YES		
J. Akard	YES	L. Jarvis	YES		
	Ålser"	Chair H. Shipley	YES		
S. Long	YES				
<b>5.a</b> .	Passed (12 YES - 0	NO - O ABS - 3 Absent)	Majority Vote		

			CE	RTIF	ICATE	OF	ELEQ	ON	OF	NOTARIES	P	UBLIC	
S	Α	CLERK	OF	THE	COUNT	Y OF	HAL	ZEN	, т	ENNESSEE	I	HEREBY	CERTIFY

JAN 1 F 2019 THE SECRETARY OF THE COUNTY OF HAL ZEN, TENNESSEE I HEREBY CERTIFY TO OFFICE OF HAMBLINGTARY PUBLIC DURING THE JANUARY 24, 2019 MEETING OF THE GOVERNING BODY: COUNTY MAYOR

NAME	HOME ADDRESS	HOME PHONE	BUSINESS ADDRESS	BUSINESS PHONE	SURETY
1. KAREN CAMERON	9474 LAKESHORE DR RUTLEDGE TN 378615913	865-312-2035	2645 W ANDREW JOHNSON HWY MORRISTOWN TN 378143213	423-586-4222	RLI
2. ELAINE M CHESTER	1655 WIND CHASE DR TALBOTT TN 37877	1865-474 3896	MORRIS BLVD STE201	423.684 6222	MERCHANTS BONDING
3. LARRY DALTON	2737 REED CHAPLE ROAD MORRISTOWN TN 37814	423-3279950	2580 BUFFALO TRAIL MORRISTOWN TN 37814	423-307-1406	THE ASSURANCE CENTER
4. JUSTIN LEE GROSS	364 RICH RD NEWPORT TN 378215170	615-308-0526	GORNATIONOR IL SIC COMUNICATION CONTRACTOR C	423-492-5990	JUSTINGROSS JUSTIN GROSS
5. ERIC THOMAS HAUN	221 LOCHMERE DR MORRISTOWN TN 378142183	423-277-6652	5716 E ANDREW JOHNSON HWY RUSSELLVILLE TN 37860		NOTARY PUBLIC UNDERWRITERS
6. GARY D HELTON 🔅 🥼 🧊	4195 MCCLISTER RD MORRISTOWN TN 37813	423-312-5895	4195 MCCLESTER RD 1	423-312-5895	NOTARY PUBLIC MUNDERWRITERS OF 11 44 11
7. CLODIE R. HINTON	1360 GUINN RD TALBOTT TN 37877	423-748-1455	5712 COMMERCE BLVD. MORRISTOWN TN 37814	423-839-2702	FARM BUAREU
8. TRACIL HODGES	725 CAIN MILL RD RUSSELLVILLE TN 378609318	423-231-7185	155 TERRACE LN	423-586-1440	CNA SURETY
5 9. PATRICIA SUSAN KENNEDY	1121 EAST BRANCH DR TALBOTT TN 37877	865-591-3662	2052 S ECONOMY RD MORRISTOWN TN 37813	4235869977	STRATE INS
10. TAMERA KIMBROUGH	180 CROSBY DR BEANSTATION TN 377085620	423-248-4327,4	5121 WINNERS CIRCLEIRD MUSIC MORRISTOWNITN 378132770	423-581-0981	CNASURED E
A 11. MARY HILL KNIGHT	3192 HARRISON RD WHITEPINE TN 37890	865-674-0632	4860 S DAVY CROCKETT PKY MORRISTOWN TN 37813	423-748-3329	BIBLE INSURANCE CO
of 12. STEVEN LEE	4184 RAMBLING RD MORRISTOWNEN 378141	423-748-5633	MORRISTOWNSTN WAR	4235855062	· 新闻的"日本作品"。
13. PAUL LUBOTINA	704 PRITCHARD DRIVE MORRISTOWN TN 37813	906-250-0948	500 S DAVY CROCKETT PKWY MORRISTOWN TN 37814	4235852638	ALLSTATE
14. TONYA M. POLIDORO	2110 PRYORS PASSING	423-312-2098	ASSIMULATING STATES AND AND SALES	423-587,9215	
15. APRIL S PURKEY	1747 CENTRAL CHURCH RD MORRISTOWN TN 378141809	423-748-1325	4327 W AJ HWY STE 6 MORRISTOWN TN 378141182	423-581-5115	SURETY
16. BRENDA ROSE	4600 BROCKLAND DRE MORRISTOWN'TN 37813	423-536-7(198	SION 215 NORTH ST.	423 586 6554	STRATEINS
17. J. RANDALL SHELTON	1330 DOYAL DR MORRISTOWN TN 378146106	423-581-1634	617 W MAIN ST MORRISTOWN TN 37814	423-586-0096	STRATE INSURANCE AGENCY
18. BRENDA FAYE TRENT	6913 DODSON FERRY RD RUSSELL VILLE TN 37860	401-115-0000-1 V	MORRISIE WORKS BLYDIAN AND AND AND AND AND AND AND AND AND A	4235814414 (	REINDEMNILY COMPANY

Batch 91 12-12-18 12-12-19 82

ECEL

NE



CLERK OF THE COUNTY OF HAMBLEN, TENNESSEE  $1 - 1(\rho - 1)$ Return to Regular Calendar DATE

Sel: From: Thru:	2018	H Fn. Accnt Obj Gp Sub Loc Pgm 3 101 50000 000 00 000 0000 000 3 101 99999 999 999 999 9999 999	EXPENDITU	OUNTS & BUE ND (101) URE REPORT TE: 12/31/2018	<b>JGETS</b>		Page: Date: Time:	1 1/7/2019 9:09 am
·			Revised Budget	Month-to-Date Expenditures	Year-to-Date Expenditures	Encumbrances	Available Funds	Avl Fnds %of Budg
		t/Description	195,456.00	12,908.41	75,804.39	24,300.00	95,351.61	48.78%
	51210	County Commission	4,800.00	0.00	0.00	0.00	4,800.00	100.00%
		Board Of Equalization	215,071.00	19,456.29	98,308.38	3,972.51	112,790.11	52.44%
		County Mayor/Executive	31,293.00	2,346.58	6,213.38	0.00	25,079.62	80.14%
1	51400 51500	County Attorney	331,686.00	27,172.44	176,655.27	1,722.44	153,308.29	46.22%
		Election Commission	308,638.00	26,953.10	144,542.10	11,907.58	152,188.32	49.31%
	51600	Register Of Deeds	221,696.00	17,969.04	102,029.06	1,372.27	118,294.67	53.36%
	51720 51750	Planning Codes, Compliance	28,500.00	1,350.00	4,300.00	0.00	24,200.00	84.91%
	51750 51760	Codes Compliance	88,632.00	4,252.27	38,596.64	0.00	50,035.36	56.45%
	51760	Geographical Information Systems	874,969.00	40,885.85	396,988.37	14,579.74	463,400.89	52.96%
	51810 51910	Other Facilities	20,320.00	1,316.09	9,034.80	821.94	10,463.26	51.49%
	52100	Preservation Of Records	415,153.00	31,640.28	184,772.72	1,046.02	229,334.26	55.24%
	52100 52200	Accounting And Budgeting	41,194.00	3,377.59	18,954.82	0.00	22,239.18	53.99%
	52200 52300	Purchasing	346,388.00	26,124.94	144,826.98	17,609.92	183,951.10	53.11%
	52300 52310	Property Assessor's Office	137,838.00	4,417.02	26,475.12	6,251.48	105,111.40	76.26%
2	52310 52400	Reappraisal Program	382,270.00	27,245.17	177,712.01	9,196.76	195,361.23	51.11%
	52400 52500	County Trustee's Office	687,632.00	49,229.43	304,763.57	1,697.15	381,171.28	55.43%
Ų.	52500 52600	County Clerk's Office	120,531.00	6,486.89	44,782.77	11,930.82	63,817.41	52,95%
	52600 52900	Data Processing	319,293.00	25,357.63	147,545.92	10,752.52	160,994.56	50.42%
		Other Finance	893,089.00	65,536.94	406,984.14	8,355.78	477,749.08	53.49%
	53100 53200	Circuit Court	440,567.00	33,908.72	197,296.57	1,545.31	241,725.12	54.87%
	53300 53320	General Sessions Court	131,344.00	9,583.76	51,884.21	4,906.62	74,553.17	56.76%
	53330 53400	Drug Court Chancon: Court	388,414.00	30,619.40	195,677.53	2,037.39	190,699.08	49.10%
	53400 53500	Chancery Court	320,229.00	22,050.88	125,323.69	2,188.10	192,717.21	60.18%
	53500 53920	Juvenile Court	853,147.00	69,769.55	431,374.44	5,150.55	416,622.01	48.83%
		Courtroom Security	3,019,631.04	287,201.68	1,517,208.65	70,658.79	1,431,763.60	47.42%
	54110 54160	Sheriff's Department	4,768.00	153.23	1,871.37	0.00	2,896.63	60.75%
	54160 54210	Administration Of The Sexual Offender Registry	3,992,040.00	336,990.27	2,229,941.46	115,937.75	1,646,160.79	41.24%
	54210 54220	Jail Morthouse	87,249.00	6,769.27	39,945.39		47,303.61	54.22%
	54220 54250	Workhouse	286,901.50	18,129.81	106,732.59	1,323.64	178,845.27	62.34%
	54250 54310	Work Release Program	220,000.00	0.00	110,000.00	0.00	110,000.00	50.00%
	54310 54410		96,153.00	6,520.90	41,300.07	3,747.01	51,105.92	53.15%
	54410	Civil Defense Other Emergency Management	186,634.00	0.00	93,317.00	0.00	93,317.00	50.00%
	54490 54510	Other Emergency Management	6,377.00	322.95	1,937.70	2,500.00	1,939.30	30.41%
	54510 54610	Inspection And Regulation County Coroner/Medical Examiner 122	131,000.00	6,124.32	49,850.64	19,833.35 <b>Re</b>	61,316.01 eturn to Regular Caler	46.81% ndar

Sel: From:	: 2018	Fn. Accnt Obj Gp Sub Loc Pgm 101 50000 000 00 000 0000 000 101 99999 999 999 999 999	HAMBLEN COUNTY A GENERAL EXPENDITU REPORT DAT		Page: Date: Time:	2 1/7/2019 9:09 am		
Thru:	2010	101 35333 333 33 333 0000 000	Revised	Month-to-Date	Year-to-Date		Available Funds	Avl Fnds %of Budg
Fnd /	Accoun	t/Description	Budget	Expenditures	Expenditures	Encumbrances	3,186.37	18.74%
101 8	54900	Other Public Safety	17,000.00	0.00	13,813.63	0.00	505,720.52	58.48%
101 5	55110	Local Health Center	864,767.00	52,429.90	320,887.48	38,159.00	505,720.52 75,000.00	50.00%
101 8	55120	Rabies And Animal Control	150,000.00	12,500.00	75,000.00	0.00	0.00	0.00%
101 8	55140	Nursing Home	5,000.00	0.00	5,000.00	0.00	4,755.00	95.10%
101 🗄	55170	Alcohol And Drug Programs	5,000.00	0:00	245.00	0.00	0.00	0.00%
101 9	55180	Children's Special Services	6,000.00	0.00	6,000.00	0.00	109,233.00	100.00%
101 :	55390	Appropriation To State	109,233.00	0.00	0.00	0.00	0.00	0.00%
101	55520	Aid To Dependent Children	0.00	0.00	0.00	0.00	0.00	0.00%
101	55530	Child Support	0.00	0.00	0.00	0.00	27,075.00	67.69%
101	55590	Other Local Welfare Services	40,000.00	0.00	12,925.00	0.00	27,075.00	0.00%
101	55710	Sanitation Management	0.00	0.00	0.00	0.00	0.00	0.00%
	55900	Other Public Health And Welfare	0.00	0.00	0.00	0.00		0.00% 50.00%
	56100	Adult Activities	11,600.00	0.00	5,800.00	0.00	5,800.00	0.00%
	56300	Senior Citizens Assistance	6,500.00	0.00	6,500.00	0.00	0.00	0.00% 50.00%
5	56500	Libraries	278,150.00	0.00	139,075.00	0.00	139,075.00	43.05%
-	56700	Parks And Fair Boards	270,497.00	20,377.88	129,315.21	24,735.36	116,446.43	43.82%
	56900	Other Social, Cultural And Recreational	324,700.00	367.18	182,432.07	0.00	142,267.93	43.82%
1201	57000	Agriculture & Natural Resource	0.00	0.00	0.00	0.00	0.00	0.00% 2.41%
	57100	Agricultural Extension Service	160,593.00	218.25	39,191.77	117,523.12	3,878.11	
	57300	Forest Service	1,000.00	0.00	1,000.00	0.00	0.00	0.00%
	57500	Soil Conservation	50,345.00	4,022.90	22,831.84	0.00	27,513.16	54.65%
	57800	Storm Water Management	30,960.00	2,687.76	3,227.76	8,510.00	19,222.24	62.09%
	58110	Tourism	54,700.00	0.00	12,766.28	0.00	41,933.72	76.66%
	58120	Industrial Development	591,000.00	0.00	50,500.00	0.00	540,500.00	91.46%
	58210	Public Transportation	0.00	0.00	0.00	0.00	0.00	0.00%
		•	23,616.00	1,377.14	10,322.78	0.00	13,293.22	56.29%
	58600	Employee Benefits	654,682.00	324.50	513,673.95	84,968.13	56,039.92	8.56%
	58900	Miscellaneous	265,404.00	2,790.84	86,846.27	0.00	178,557.73	67.28%
		Community Services	6,000.00	0.00	5,000.00	0.00	1,000.00	16.67%
	91110	General Administration Projects	73,188.00	0.00	0.00	0.00	73,188.00	100.00%
	91120	Administration Of Justice Projects	517.50	0.00	517.50	0.00	0.00	0.00%
	91130	Public Safety Projects	257,000.00	4,900.00	76,905.65	92,951.88	87,142.47	33.91%
	91140	Public Salety Projects Public Health And Welfare Projects	0.00	0.00	0.00		0.00	0.00%
	91150	Social, Cultural And Recreation Projects	0.00	0.00	0.00	0.00	0.00	0.00%
	91190 91190		23,050.00	0.00	8,962.62	0.00 Re	14,087.38 aturn to Regular Calen	61.12% ndar

Sel:         Year         Fn.         Obj         Gp         Sub         Loc         Pgm           From:         2018         101         50000         000         000         000         000           Thru:         2018         101         99999         999         999         999         999	HAMBLEN COUNTY A GENERAL EXPENDIT REPORT DA		Page: Date: Time:	3 1/7/2019 9:09 am		
	Revised Budget	Month-to-Date Expenditures	Year-to-Date Expenditures	Encumbrances	Available Funds	Avi Fnds %of Budg
Fnd Account/Description	93,000.00	-2,003.48	35,010.08	0.00	57,989.92	62.35%
101 99100 Transfers Out	\$ 20,202,406.04	\$ 1,322,163.57	\$ 9,466,701.64	\$ 722,192.93	\$ 10,013,511.47	49.57%

\_\_\_\_\_

Sel: From:	Year Fri Accent Obj Gp Sub Loc Pgm 2018 116 50000 000 00 000 0000 000 2018 116 99999 999 99 999 9999 999	SOLID WASTE	HAMBLEN COUNTY ACCOUNTS & BUDGETS SOLID WASTE/ DITATION (116) EXPENDITURE REPORT REPORT DATE: 12/31/2018					
Thru:		Revised Budget	Month-to-Date Expenditures	Year-to-Date Expenditures	Encumbrances	Available Funds	Avl Fnds %of Budg	
	ccount/Description	2,434,182.00	168,597.00	1,072,726.75	211,492.10	1,149,963.15	47.24%	
116 5	5710 Sanitation Management	\$ 2,434,182.00	\$ 168,597.00	\$ 1,072,726.75	\$ 211,492.10	\$ 1,149,963.15	47.24%	

. ...

-----

....

.. .. .......

Sel: From Thru			ND (131) IRE REPORT E: 12/31/2018		Page: Date: Time:	1 1/7/2019 9:11 am	
		Revised Budget	Month-to-Date Expenditures	Year-to-Date Expenditures	Encumbrances	Available Funds	Avl Fnds %of Budg
Fnd	Account/Description	438,800.00	27,477.65	212,971.29	19,906.96	205,921.75	46.93%
131	61000 Administration	•	92,333.49	469.318.49	49,629.24	710,861.27	57.80%
131	62000 Highway And Bridge Maintenance	1,229,809.00	28,220.10	139.815.79	18.637.25	184,011.96	53.73%
131	63100 Operation And Maintenance Of Equipment	342,465.00	28,220.10	15,798.00	0.00	12,927.00	45.00%
131	66000 Employee Benefits	28,725.00	0.00	0.00	354,500.00	929,500.00	72.39%
131	68000 Capital Outlay	1,284,000.00 \$ 3,323,799.00	\$ 148,031.24	\$ 837,903.57	\$ 442,673.45	\$ 2,043,221.98	61.47%

December	2018							+		<b>C</b>	Total	Тах Мар	Group	Parcel
Permit	Date	Applicant	Туре	Address	Construction	<u>Permit</u>	<u>sw</u>	Plumbing	<u>Mech.</u>	<u>Gas</u>	Total		Group	101.00
14-1286	12/3/18	Virginia Long	DWMH/deck	3430 Beaver Rd	\$89,363.00	\$375.00					\$375.00	017		· · · · ·
14-1287	12/3/18	Kristen Glass	above grd pool	1120 Hickory View Dr	\$350.00	\$50.00					\$50.00	040H	A	100.00
14-1288	12/3/18	Mercy Bapt	remodel into room	3190 Valley Home Rd	\$1,100.00	\$20.00					\$20.00	056		016.04
14-1289	12/5/18	Daniel Kidd	House 2961 sqft	4263 Clyde Thomas Rd	\$328,453.00	\$1,652.50	\$100.00	\$125.00	\$20.00		\$1,897.50	058	-	25.01
14-1290	12/4/18	Melvin Greene	storage bldg	7330 St Clair Rd	\$15,000.00	\$0.00					\$0.00	012		026.14
14-1291	12/12/18	Jeff Perry	barn	1730 Silver City Rd	\$3,000.00	\$180.00					\$180.00	028		007.02
14-1292	12/6/18	David Craft	garage attached	4740 Stapleton Rd	\$22,500.00	\$210.00				· · · · ·	\$210.00	035C	D	006.00
14-1293	12/6/18	Stan Mayes	carport det	835 Kidwell Ridge Rd	\$1,937.00	\$25.00					\$25.00	040		047.00
14-1294	12/7/18	Roy Hayes	garage det	2565 Sulphur Springs Rd	\$5,000.00	\$195.00					\$195.00	049		072.01
14-1295	12/7/18	Michael Hurley	DWMH/deck	1776 Little Mountain Rd	\$47,999.00	\$375.00					\$375.00	036	·	020.04
14-1296	12/11/18	Grover Jones	deck	595 Greenbriar Rd	\$700.00	\$25.00		· ·		+	\$25.00	054		008.00
14-1290	12/13/18	Austin Howard	DWMH/deck	1420 Dover Rd	\$95,500.00	\$375.00					\$375.00	035		030.22
14-1298	12/13/18	Bobby Hayes	access bldg 12x20	5949 Brights Pike	\$3,500.00	\$60.00					\$60.00	011		047.12
14-1299	12/18/18	Joy Capps(Hearn)	addition	7382 Circle Point Dr	\$25,000.00	\$143.00					\$143.00	046D	<u> </u>	007.00
14-1299	VOID	aby capps(nearly	Void									ļ		<u> </u>
	12/20/18	Sequoyah Coun	excavating	142 Boy Scout Rd			\$100.00				\$100.00	003		001.00
031-18/19	12/20/18	Roy Speed	deck attached	7894 Melanie Cr	\$13,000.00	\$25.00					\$25.00	046E	A	001.00
14-1301	12/20/18		DWMH/dock	2674 Helton-Gaby Road	\$10,000,00	\$375.00		-			\$375.00	024D	C	006.00
<u>14-1302</u>			garage det	7636 W Pierce St	\$19,700.00	\$228.00					\$228.00	046E	A	022.00
<u>14-1303</u>	12/28/18	Robin Speed Terry Warren	House 1383 sqft	7784 Wells Rd	\$140,000.00	\$883.50	\$100.00	\$95.00	\$20.00		\$1,098.50	046		028.00
<u>3 14-1304</u>			excavating	Lot 56 Panther Lake	· · · · · ·		\$100.00				\$100.00	0401	A	015.00
P033-18/19	12/27/18	Anthony Burke	excavating								<b>\$0</b> ,00	- <b>-</b>		
							1				\$0.00	<u> </u>		
											\$0.00		_	
1939 - Liter Jan					E TERATERO	- Alexandre	Series .	· · · · · · · · · · · · · · · · · · ·	3000	SOADU	\$5,857.00			
	Total	BALL CONTRACT AND ADDRESS OF A 19	in the second		a fair an an ann an Anna an Ann	ali - calendari (1973) - Tra malia damarana (	s. is f					à		
second of the	is non		http://www.wateria.com/and/and/and/and/and/and/and/and/and/and											
					Total No.	Amount		Total	1	ļ ,		447.67	ាកពាម	Ne viles
		·	·		Total No.	\$7.00		\$0.00	December	· · · · · · · · · · · · · · · · · · ·	<u></u>	<u>์ เคลิท</u> าส	a second s	
				Copies and Miscellaneous	+	\$75.00		\$0.00	Grand					
		<u>_</u>		Re-Zoning Request	+			\$0.00	Total:	\$6,157			1	
		·		Variance Request	<u> </u>	\$50.00		\$300.00	Total.			-		
· • •			 	Plat Approval	+	\$150.00			2018-2019			-		
		3 lots or	more	Land Disturbance/Development		\$100.00		\$0.00	Running				1	
L				Use on Review		\$50.00		0.00 00.	-1 -		•			
				Refunds			CALLER C.	\$1,619.00	S2	64.932.47	· · ·			+
				Total Collected		and a state of the second s		5300.00	Total:	04.932.47	· · · · · · · · · · · · · · · · · · ·			

### LAW OFFICES CAPPS, CANTWELL, CAPPS & BYRD P.O. Box 1897

1004 WEST FIRST NORTH STREET MORRISTOWN, TENNESSEE 37816-1897

PAUL R. CAPPS (1922-2003)

CHRISTOPHER P. CAPPS DAVID S. BYRD

ELIANA LEAL, ASSOCIATE



TELEPHONE: (423) 586-3083 FACSIMILE: (423) 586-0513 WHBSITE: cappsbyrdlaw.com E-MAIL: info@cccblaw.com

December 31, 2018

Mr. Bill Brittain, County Mayor Hamblen County Courthouse 511 West Second North Street Morristown, TN 37814

### RE: INVOICES FOR LEGAL SERVICES RENDERED ON BEHALF OF HAMBLEN COUNTY, TENNESSEE - DECEMBER, 2018

Dear Bill:

Please find enclosed three (3) invoices representing legal services rendered on behalf of Hamblen County, Tennessee during the month of December, 2018.

....

As usual, one invoice covers our General/Miscellaneous File and two (2) invoices cover separate county departments.

Please review these invoices, and if you have any questions, please do not hesitate to contact me.

With best regards, I remain,

Very truly yours,

ristopher P. Capps/alg

Christopher P. Capps

CPC/alg

Enclosures

C WSERSAMY GREERVOOCUMENTSPUBLIC FOLDERSDOCUMENTSHAMBLEN COUNTYLETTERSVOIRBRITTAIN BELL(INVOICE)-12-31-18 DOCX

## Law Office of Capps, Cantwell, Capps, & Byrd

P.O. Box 1897 Morristown, TN 37816-1897

## INVOICE

Invoice # 416 Date: 01/04/2019 Due On: 02/03/2019

Hamblen County Government Hamblen County Courthouse 511 West Second North Street Morristown, TN 37814

### 00027-Hamblen County Government

### **General Account**

- RVEP	<u> Ste</u>	at papil a	and second	11.0	TO DE
Service	12/04/2018	Audit letter work; phone conferences with Cinc and Jeff Thompson	ly Dibb 1.00	\$150.00	\$150.00
Service	(2/05/20)(3) 21 TH, 1999	Termile menusions and the sound, employee main strength and the sound of the sound	policy; e+ 0,20	\$150.00	\$30.00 1907 2
Service	12/06/2018	Phone conference with Bill Brittain, Cindy Dibb Scott Thomas re: landfill; phone conference w Dibb re: notice	o and 0.75 ith Cindy	\$150.00	\$112.50
Service	12/07/2018	Francis, menul (Clevic Similarice, pending Roa and Ricensericity Policies) > (2700 committee mee aptroversion accurate series (Sindy Clebb recondice) Romantice activity and series	eling;	\$150.00	<b>\$82.50</b>
Service	12/10/2018	E-mails from and to Steve Austin re: county er policy; committee meeting; phone conference Cindy Dibb	nployee 1.20 with	\$150.00	\$180.00
Service	12/17/2018	E-mails from Gilidy Dibb re: 12/20 commission and Holden public records request; respond to request; review and revise notice	n meeting 0.75 n records	\$150.00	\$112.50
Service	12/18/2018	Phone conference with Cindy Dibb re: open re request	ecords 0.20	\$150.00	\$30.00
Service	12/20/2018	E-mail from Kelley Barnhart re pending litigat	ion 0.10	\$150.00	\$15.00
Service	12/28/2018	E-mails from and to Cindy Dibb re: notice	0.10	\$150.00	\$15.00
	· •		ı	otal	\$727.50

## **Detailed Statement of Account**

### **Current Invoice**

thic solution	vicinita sincerivadi e e E	nonnene Ex	in the state of th	Million Realing and
\$727.50	\$0.00	\$727.50	02/03/2019	416
\$727.50	Outstanding Balance	₩₩₩₩₩₩₩₩₩₩₩₩₩₩₩₩₩₩₩₩₩₩₩₩₩₩₩₩₩₩₩₩₩₩₩₩		ny ny amin'ny any amin'ny ana amin'ny tanàna amin'ny tanàna amin'ny tanàna amin'ny tanàna dia kaominina dia kao
\$0.00	Amount in Trust			
\$727.50	Amount Outstanding	Total		

à

Please make all amounts payable to: Law Office of Capps, Cantwell, Capps, & Byrd

Please pay within 30 days.

Page 2 of 2

ł

## Law Office of Capps, Cantwell, Capps, & Byrd

P.O. Box 1897 Morristown, TN 37816-1897

## INVOICE

Invoice # 417 Date: 01/04/2019 Due On: 02/03/2019

Hamblen County Government Hamblen County Courthouse 511 West Second North Street Morristown, TN 37814

### 00068-Hamblen County Planning Department

### Planning

- 157700	lai (t)	:Deyaldi	na l	Chenilly	line -	TRAFT
Service	12/03/2018	E-mail from Tina Whitaker re: C	rinnon	0 <u>.</u> 05	\$150.00	\$7,50
Service	ALE FUIL	Camerican and Wales Charles	oning violation	0.05	\$160.00	17.50
Service	12/06/2018	E-mails from and to Tina White	ter re: zoning violation	0.05	\$150.00	\$7.50
Service	alester being	Mital gavalla merabit 400		0,50	S150,000	672.00
Service	12/13/2018	E-mail from Tine Whitaker re: 2	oning violation	0.05	\$150.00	\$7.50
Service	\$12/17/2018	teanillation and Wallaker re-C	ulley	0.05	\$160.00	\$7,50
		5.		Subte	otal	\$112.50
			tr	voice Disco	unt	\$17.75
		Credit fo	check received from Te	resa West re:	Drinnon ci	ation cost
				Т	otal	\$94.75
Detaile	d Statem	ent of Account				
Current	Invoice					
Involu	e Nûmber	Due On 👔 🗼 Amour	t Due Paymen	ts Received	Béle	nce Due :
	ng sang sales		an in the first from a first the set for the set of the	an da Mandal ( an an an an 2013) an		Gagitti i Artinia

Page 1 of 2

\$94.75	\$0.00	\$94.75	02/03/2019	417
\$94.75	Outstanding Balance		an 1997 (na hana an an ann an an an an an an an an an	A. Back Harden (Apple Book of the Apple (Antonio Apple) (Antonio Apple (Apple (Appl
\$0.00	Amount in Trust			
\$94.75	Total Amount Outstanding	-		

Please make all amounts payable to: Law Office of Capps, Cantwell, Capps, & Byrd

Please pay within 30 days.

Page 2 of 2

## Law Office of Capps, Cantwell, Capps, & Byrd

P.O. Box 1897 Morristown, TN 37816-1897	INVOICE
	Invoice # 419 Date: 01/04/2019
	Due On: 02/03/2019
Hamblen County Road Department	
511 West Second North Street Morrislown, TN 37814	

## 00055-Hamblen County Road Department

## **Road Department**

C

CHERRY .				1051107	. सर्वरू	46664
Service	12/18/2018	Phone conference with Barry	Poole re: road issua	0.25	\$160.00	\$37.50
200 BOLL (499-5)			 	т	otal	\$37.50
		l				
Detaile	d Statem	ent of Account				

#### **Current Invoice**

an a	and the second second		Minaria	manadia
419	02/03/2019	\$37,50	\$0.00	\$37.50
يى بىلىپ مىيەر يېلىك تىلىك تىلىك بىلىك يېلىك يېلىك يېلى يېلىپ يېلىك يېلى	n angen an angen an angen a		Outstanding Balance	\$37.50
			Amount in Trust	\$0.00
		Tot	al Amount Outstanding	\$37,50
	l			
Please make all amounts	s payable to: Law Office of G	apps, Cantwell, Capp	os, & Byrd	
Please pay within 30 day	/\$.			

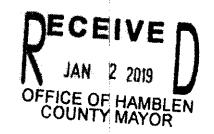
| Page 1 of 1

in the second

MONTHLY REPORT Hamblen County Coroner P.O. Box 1479 Morristown, Tennessee 37816-1479 Phones (423) Home 581-6229 Fax 289~1262 Cell 312-6322

January 1, 2019

Hamblen County Commission C/O Mr. Bill Brittain, County Mayor Hamblen County Court House Morristown, Tennessee 37814



Dear Commissioners:

The following Coroner calls were investigated by me during the month of December along with being on call 24/7/365, recording/maintaining statistics, prepare reports, training, assisting, directing and reviewing each call, and the work of all Deputy Coroners and, serving as liaison between Medical Examiner and Pathologist; collecting, preparing and shipping toxicology specimens and reviewing/approving all cremation requests.

Call# Case# date )	NAME, AG	SE, HOME ADDRESS *1
1. 18480 **11-23-18	Mr. (	Charles O'Day, 96, 1011 Tennessee Avenue
2. 18483 12-01-18 1	Mrs. Z	Anna Thibodeaux, 93, Groves, Texas
3, 18484 12-01-18	Mrs. I	Della Lawson, 70, 5850 Old Russellville Pike
		Judy Goins, 75, 392 Farm Road
5, 18489 12-06-18 1	Mrs. 1	Ida Pagan-Astacid, 64, 1124 Yankee Street
6. 18490 12-07-18 1	Mrs, E	Beatrice Williams, 81, 673 Whipporwill Drive
7. 18492 12-07-18	Mr. (	Charles Hagwood, 82, 739 East Second North Street
18495 12-08-18 1	Mrs. d	Josephine Gladson, 79, 325 Brown Avenue
18501 12-11-18	Ma. J	Jessica Dalton, 33, 1450 Mullins Road
10. 18502 12-11-18 1	Mrs. (	Christine Hopkins, 72, Pikeville, KY
11. 18503 12-12-18 1	Mrs. (	Christine Woods, 94, 804 Grand View Street
12. 18505 12-13-18 1	Mrs. i	Juanita Eldridge, 85, 8046 Whetsel Road
13. 18506 12-14-18	Mrs. S	Sandra Hartsock, 67, 1690 Buruzzell Lane
14. 18507 12-14-18 1	Mr. V	William Wilson, 89, 1803 Hugh Drive
15. 18509 12-14-18 1	Mr. P	Ronald Schnura, 88, Bulls Gap, TN
16. 18512 12-17-18 1		Nina Taber, 94, 443 Spruce Street
17. 18514 12~19-18 1		Freeda Davidson, 93, 1282 Cedar Creek Road
18. 18515 12-19-18 1	Mrs. N	Cayne Smith, 89, Mohawk, TN
19. 18517 12-19-18 1	Mr. I	Joseph Burch, 54, 1702 Thomas R. James Drive
20. 18518 12-23-18 1	Mrs. H	Betty Lawson, 77, 3595 Talley Road
21. 18521 12-25-18 1	Mrs. d	Janet Christenson, 80, 2665 Lantern Drive
22. 18524 12-28-18 1		Sdward Rich, 87, 2520 Cedar Creek Road

If I may <u>ever</u> provide any additional information or assistance, please feel free to <u>sontact me at any time</u> on my cell phone 423-312-6322.

Eddie R. Davis \* Hamblen County Coroner C: Hamblen County Medical Examiner \*\*Omitted from previous Monthly Report

idicates Autopsy Performed

TAll home addresses are Hamblen County unless otherwise stated. & Toxicology Samples Collected by Coroner's Office and sent to: AXIS Forensic !oxicology Lab, Indianapolis, IN 01/01/2019 5:44 PM FAX

MONTHLY REPORT Hamblen County Deputy Coroner Post Office Box 577 Russellville, Tennessee 37860-0577 Phone: 423-585-7117

January 1, 2019

Hamblen County Commission C/O Mr. Bill Brittain, County Mayor Hamblen County Court House Morristown, Tennessee 37814

Dear Commissioners:

The following Coroner calls were answered by me during the month of December.

CALL#	CASE# I	DATE NAME, AGI	E, HOME ADDRESS *1
1.	18481	**11-29-18 Ms.	Edna Rohrbaugh, 82, 1112 East Second North St
2.	*18482	12-01-18 Ms.	Sharon Warner, 55, 8870 East A.J. Highway
З.	*18486	12-04-18 Mrs.	Priscilla Cantwell, 30, Bulls Gap, TN
4.	18487	12-04-18 Mr.	Robert Pratt, 78, 321 Lady Smith Lane
5.	18488	12-05-18 Mr.	Edward Taylor, 92, 739 East Second North St
6.	18491	12-07-18 Mr.	James Gilliam, 87, 739 East Second North St
7.	18498	12-10-18 Mr.	Floyd Thompson, 33, 517 Houston Street
8.	18500	12-11-18 Miss.	Carolyn Coffman, 65, 3024 Valley Home Road
9.	18508	12-14-18 Miss.	Verla Dalton, 86, 1036 Ned Clark Road
1	18516	12-19-18 Mr.	Thomas Lewis, 82, 6460 Nicholson Road
11.	18522	12~26-18 Mr.	James Masengill, 70, 2322 Monterey Road
12.	12525	12-28-18 Mr.	Kenny Hurst, 65, 580 Housely Street
13.	12526	12-31-18 Mrs.	Sylvia Morelock, 77, 359 Lakeshore Road

I certify that I attended to the cases listed above. I request the allocated fees of \$40.00 per call:

13 Calls X \$40. = \$520.

Sincerely,

SIGNATURE ON FILE J.R. Thompson, Jr. Deputy Coroner

ard/jrt

:C: Hamblen County Medical Examiner \*\* Omitted from Previous Monthly Report \* Indicates Autopsy Preformed \*1 All home addresses are Hamblen County unless otherwise stated. : Toxicology Samples Gathered and Sent to AXIS Forensic Toxicology (Formerly II aboratories), Indianapolis, IN \*\* Omitted from previous Monthly Report

MONTHLY REPORT Hamblen County Deputy Coroner 7763 Melanie Circle Talbott, Tennessee 37877 Phone: 423-586-6310 January 1, 2019 Hamblen County Commission C/O Mr. Bill Brittain, County Mayor Hamblen County Court House Morristown, Tennessee 37814 Dear Commissioners: The following Coroner calls were answered by me during the month of December. CALL# CASE# DATE NAME, AGE, HOME ADDRESS \*1 Donna Young, 66, 4889 Brights Pike 1. 18494 12-07-18 Ms. 2. 18499 12-11-18 Mr. Roger Denton, 65, 1592 Ledean Drive I certify that I attended to the cases listed above. I request the allocated fees of \$40.00 per call: 2 Calls X \$40. = \$80.00 Sincerely, SIGNATURE ON FILE Jimmy Peoples Deputy Coroner erd/jp CC: Hamblen County Medical Examiner \* Indicates Autopsy Preformed \*1 All home addresses are Hamblen County unless otherwise stated. Toxicology Samples Sent to AXIS Forensic Toxicology (Formerly AIT δ. Laboratories), Indianapolis, IN

155

01/01/2019 5:45 PM FAX

MONTHLY REPORT Hamblen County Deputy Coroner 1925 Deer Ridge Drive Morristown, Tennessee 37813 Phone: 423-586-252

January 1, 2019

Hamblen County Commission C/O Mr. Bill Brittain, County Mayor Hamblen County Court House Morristown, Tennessee 37814

Dear Commissioners:

The following Coroner calls were answered by me during the month of December.

CALL	# CASE#	DATE	NAME, I	AGE, HOME ADDRESS *1
1.	18493	12-07-18	Ms.	Joseph Pearman, 65, Watauga, TN
2.	18497	12-09-18	Mrs.	
З,	18504	12-12-18	Mr.	Paul Morse, 79, 1769 Lime Stone Path
4.	18511	12-16-18	Ms.	Dreama Mathis, 56, White Pine, TN
5.	18513	12-18-18	Mr.	Robert Sullivan, 91, 1833 Emerson Street
6.	18519	12-24-18	Mrs.	Linda Myers, 70, Tazewell, Th
7.	18520	12-24-18	Mr.	Tonny Belcher, 69, Bean Station, TN
8.	18523	12-27-18	Miss.	Annetta Odom, 75, 350 Jerry Drive

I wrify that I attended to the cases listed above. I request the allocated fees of \$40.00 per call:

8 Calls X \$40. = \$320.00

Sincerely,

SIGNATURE ON FILE

Todd Giles Deputy Coroner

erd/tg

CC: Hamblen County Medical Examiner \* Indicates Autopsy Preformed \*1 All home addresses are Hamblen County unless otherwise stated. \$ Toxicology Samples Sent to AXIS Forensic Toxicology (Formerly AIT Laboratories), Indianapolis, IN

C

01/01/2019 5:45 PM FAX MONTHLY REPORT Hamblen County Deputy Coroner 437 Britton Drive Talbott, Tennessee 37877 Phone: 423-312-7510 January 1, 2019 Hamblen County Commission C/O Mr. Bill Brittain, County Mayor Hamblen County Court House Morristown, Tennessee 37814 Dear Commissioners: The following Coroner calls were answered by me during the month of December. NAME, AGE, HOME ADDRESS \*1 CALL# CASE# DATE Shields Trent, Sr. 83, 724 Spoon Circle 12-09-18 Mr. 1. 18496 James Hodge, 50, 625 Lakeway Road 12-15-18 Mr. 2. 18510 I certify that I attended to the cases listed above. I request the allocated fees of \$40.00 per call: 2 Calls X 340. = \$80.00Sincerely, SIGNATURE ON FILE Jeffery Holt Deputy Coroner erd/jh CC: Hamblen County Medical Examiner \* Indicates Autopsy Preformed \*1 All home addresses are Hamblen County unless otherwise stated. Toxicology Samples Sent to AXIS Forensic Toxicology (Formerly AIT 2 Laboratories), Indianapolis, IN Return to Regular Calendar

157

01/01/2019 5:45 PM FAX MONTHLY AUTOPSIES PENDING REPORT Hamblen County Coroner P.O. Box 1479 Morristown, Tennessee 37816-1479 Phone (423): Office/Home; 581-6229 Fax; 289-1262 Cell; 312-6322 Email: coroner@musfiber.com

December 1, 2018

÷

In an effort to keep all files current, the following Hamblen County Coroner/Medical Examiner's cases have not been closed pending receipt of the final Autopsy or Toxicology Report.

#### AUTOPSY

- # CASE# DATE ORDERED NAME, AGE
- 10-19-18 Mrs. Scarlet Davis, 43 1. 18420
- 12-01-18 Ms. Sharon Warner, 55 2. 18482
- 12-04-18 Mrs. Priscilla Cantwell, 30 3. 18486

### TOXICOLOGY

11-07-18 Mrs. Brenda Grooms, 60 1, 18443

If I may provide any additional information or assistance please feel free to contact me at any time.

incerely

Eddie R. Davi Hamblen County Coroner

Hamblen County Mayor & County Commission CC: Hamblen County Medical Examiner

Hamblen County Commission Finance Committee Information Purposes Only



### Report of Budget amendments approved by County Mayor during the month of December

Month December Year 2018-2019

 Fund
 #101
 DEPT:
 Planning and Zoning

 Account Number
 Description
 Increase
 Decrease

 APPROPRIATIONS:
 1,426.50
 1,426.50

 51720.355
 Travel
 1,426.50

Brief Descriptions of issue:	
To reclassify appropriations to cover the cost of a building perm Refund was approved by Planning Commission on 12/4/18.	nit refund for Adam Bailey.
ο το	and a set and the set of the set

#### **Requesting Department**

Signature:	Ina Whitaker
Title :	Repartment Manager
Date:	12-5-18
Approval by	y County Mayor
Signature:	- sel Duffain
Title :	County Mayor
Date:	12-5-18

For Finance Department Only: Reviewed by:				
Budget Amendment 101-023				

Hamblen County Commission Finance Committee Information Purposes Only



### Report of Budget amendments approved by County Mayor during the month of December

Month December Year 2018-2019

 Fund
 #101
 DEPT:
 Sheriff's Department

 Account Number
 Description
 Increase
 Decrease

 Account Number
 Description
 Increase
 Decrease

 64110.450
 Tires and Tubes
 2,000.00

 54110.599
 Other Charges
 2,000.00

to reclassify appropriations	o cover the cost of tires for one of the na	cotics vehicles and additional charges for
remainder of the year		
· · · · · · · · · · · · · · · · · · ·		
Requesting Department		

12-18-18 Date: **Approval by County Mayor** Signature: Title : Date:

For Finance Department Only: Raviewed by: <u>ADA</u>	
Budget Amendmont 101 - 025	

Hamblen County Commission Finance Committee Information Purposes Only

Fund



# Report of Budget amendments approved by County Mayor during the month of Decimber

Month December Year 2018-2019

#101

DEPT: Sh

Sheriff's Department

Account Number	Description	Increase	Decrease
	APPROPRIATIONS:		
54110.334	Maintenance Agreemente	900.00	
54110.485	Office Supplies		900.0
<u> </u>		······	
			<u> </u>
	╺╾╆╶┈╼┲╼╴┈╈╴┈╸╈╼╼┲╼╸╶╸╸╴╴╸╸╸╸╸╸		
	<del></del>		
	and the second		

Brief Descriptions of issue:			
l'o reclassify appropriation	a to cover the cost of Axon invoice fo	r Sheriff's Dept. yearly maintenance agreeme	nt
			·
······································			•

Requesting	Department	
Signature:	annot julie	
Title :	Executive assistant	
Date:	12-11-18	
Approval by	y County Mayor	
Signature:	Bill Buttain	
Title :	Caunty Mayor	
Date:	12-12-18	

For Finance Department Only: Reviewed by: ADH
Budget Amendment 101-024

## **Regular Calendar Items**

Motion by Jim Stepp, seconded by Chris Cutshaw to add to regular calendar Resolution 19-03- Reimbursement Resolution for the Jail/Justice Center Project to Jail Study Committee as Item 8.c.

All in Favor say I

Jeff Akard Chris Cutshaw Scotty Long Randy DeBord Wayne NeSmith Thomas Doty Jim Stepp Tim Goins Howard Shipley Tim Horner Taylor Ward Doe Jarvis – Opposed Absent Bobby Haun Joe Huntsman

Motion Passed.

5.b.

Motion by Jim Stepp, seconded by Thomas Doty to approve regular calendar items with additions Resolution 19-03- Reimbursement Resolution for the Jail/Justice Center Project to Jail Study Committee as Item 8.c.

ALL STOL (M) YES vacant J. Stepp T. Ward YES YES T. Horner W. NeSmith YES C. Cutshaw YES VChairT. Goins YES YES **R.** Debord a kating ta ta (2) YES T. Doty Absent B. Haun NO L. Jarvis YES J. Akard **Chair H. Shipley** YES Absent ). Huntsman S. Long YES Passed (11 YES - 1 NO - 0 ABS - 3 Absent) Majority Vote > 5.6

## **REGULAR CALENDAR**

Order #	Vote	Item	A
1		Recognition/Presentations/Proclamations (Commission Chairman Howard Shiple)	
/ -	1	a. None	
			(award Shinlay)
2		Public Comment Regarding Business of the Agenda Only (Commission Chairman H	IOWALD SIMPLEY
		(a section Chairman Howard Shinley)	
3		Nominations/Appointments (Commission Chairman Howard Shipley)	
	Vote	a. Ag Committee (Off the Board)	
	. <u></u>	Lowland Waste Solutions, LLC Request - Class III Landfill (Commission Chairman F	loward Shipley)
4	Vote	a. Lowland Waste Solutions, LLC – Request to Operate Class III Landfill	1
	VULE		
5		Calendar and Rules Committee Report (Chairman Joe Huntsman, Sr.)	
-	Vote		
i	Vote	b. Approval of Regular Calendar Items	
	Vote	c. Committee Meeting Start Time Change	
6		Approval of Consent Calendar (Commission Chairman Howard Shipley)	
:	Vote	a. Consent Calendar	
	L		
7		Education Committee (Chairman Bobby Haun)	
	Vote	a. Resolution 19-02 Reimbursement Resolution	
		1 11 cture to Committee (Chairman Taylor Ward)	
8		Jail Study Committee (Chairman Taylor Ward) a. Reaffirm Vote to Locate New Jail on Allison Street (1/3/19 Recommendation)	
	Vote Vote	- $        -$	
	vole	C. Resolution 19-03 Reimbursement Resolution	
<u> </u>		Finance Committee (Chairman Randy DeBord)	
5	Vote		
	Vote	a second state of the second second Well Mart Foundation Grant	
	1	c. Budget Amendments:	
	Vote	e I. Fund #101 County Clerk \$20,000	1
	Vote		
	Vote	e III. Fund #101 Other Facilities \$612	
	Vote	e IV. Fund #101 Sheriff's Department \$11.60	
	Vote	e V. Fund #131 Highway Department \$4,903	
	<u> </u>	- Lin a - Lin Committee (Chairman Tim Coins)	
10		Public Services Committee (Chairman Tim Goins) e a. Approval of 2019 Hamblen County Road List	
	Vote	e b. Surplus Items from Sheriff's Department	
11		Personnel Committee (Chairman Thomas Doty)	
11	Vote	e a. County Mayor Executive Assistant Search	
12		Public Comment – General (Commission Chairman Howard Shipley)	
13		Announcements /Informational Items /Upcoming Meeting Dates (Commission C	Chairman Howard Shipley)
		Eebruary Committee Meetings: Monday 2/11/19 @ 5 p.m. at Courthouse La	rge Courtroom
		he Eebruary County Commission Meeting: Thursday 2/21/19 @ 5 p.m. at Courth	iouse Large Courtroom
		c. Jail Study Committee Meeting: Wednesday 2/13/19 @ 5 p.m. at Courthouse I	Large Courtroom
, 			
14		Adjournment (Commission Chairman Howard Shipley)	
	<u> </u>		Thursday, January 24, 201
			Thursday, January 24, 201


## **Committee Meeting Start Time Change**

Motion by Jim Stepp, seconded by Thomas Doty to approve to move monthly Hamblen County Legislative Body Committee meetings to being at 5:30p.m. beginning February 2019.

J. Stepp	(M) YES		
T. Horner	YES	T. Ward	YES
C. Cutshaw	YES	W. NeSmith	YES
R. Debord	YES	VChairT. Goins	YES
R. Manne		T. Doty	<b>(2) YES</b>
J. Akard	YES	L. Jarvis	YES
	Absent	Chair H. Shipley	YES
S. Long	YES		
5. <b>d</b> .	Passed (12 YES - 0	NO - 0 ABS - 3 Absent)	Majority Vote

## **Consent Calendar**

Motion by Doe Jarvis, seconded by Thomas Doty to approve the consent calendar.




CONSENT CALENDAR		Hamblen County Legislative Boo
)rder #	ltem	Placed From
1	Approval of the Previous Month's Minutes – December 20, 2018	Commission Chairman
2	Approval of Notaries	County Clerk Penny Petty
3	Expenditure Reports – December 2018	Finance Committee
4	Planning Commission Building Permit Log – December 2018	Finance Committee
5	County Attorney Invoices – December 2018	Finance Committee
6	Coroner's Monthly Report – December 2018	Finance Committee
7	Budget Amendments Approved by County Mayor I. Fund #101 Planning and Zoning \$1,426.50 II. Fund #101 Sheriff's Department \$2,000 III. Fund #101 Sheriff's Department \$900	Finance Committee
		Thursday, January 24,

### **Education Committee**

Randy DeBord made a recommendation to approve \$495,000 instead of \$660,000

Then motion by Randy DeBord, seconded by Thomas Doty.



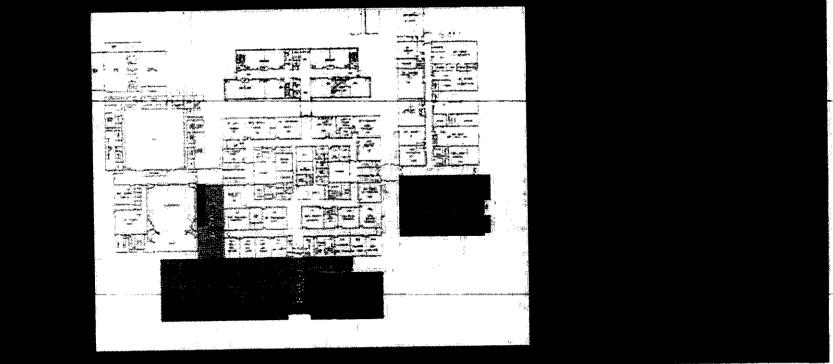
HAMBLEN COUNTY BOARD OF EDUCATION West High School Project Presentation to Hamblen County Commission

edisidiy 24, 2925

MONTEN COMPANY

Return to Regular Calendar





January 24, 2019



- - a. Main building
- b. Gym/Auditorium
- 4. New Waste Water Lines

-

ium Pli

- 5. New Safety Designs
  - 6. New Classrooms
- 7. Repurposed CTE Space
- 8. Redesigned Front Entry
- 9. Repurposed Office Space
  - 10. Replace Lost Parking
- 11. Limited Traffic Intervention



# Construction Schedule

- Schematic/Design 9 weeks
   Construction Doc. 8 weeks
   Fire Marshal Review 4 weeks
   Bid Review 4 weeks
   Awarding of Contract 2 weeks
   Construction 12 months
   Design/Construction 18 months
   Construction Start August 2019
- 9. Finish Date August 2020



anuary 24, 2019

# Finance Schedule

### 1. Architectural/Engineering Fees (5.5%)

- a. Schematics (15% \$99,000)
- b. Design (30% \$198,000)
- c. Construction Doc. (30% \$198,000)
- d. Bidding (5% \$33,000)
- e. Construction Monitor (20% \$132,000)


### 2. Contractor Fees

- a. Months 1-4 (5% or 20%)
- b. Months 5 10 (13.5% or 67.5%)
- c. Months 10-12 (4% or 12%)



## nofissubil fo brack ynnoù naldmal Gezigief gribler grigeg

- 1. Design Fees a. Begin this month
  - b. Capture summer work
  - c. Total \$660,000
- 2. Commitment to Project
  a. Begin July/August 2019
  b. Total \$12 million
  c. Firm cost June/July
  - d. Spend money responsibility



Request 500,000

fed peduviting 12,000,000


## Hamblen County Board of Education Financial Statement and Commitment

- 1. Create a True Partnership
- 2. Maintain Transparency
- 3. Maintain Open Communication
- 4. Provide Routine Updates
- 5. Value Engineer
- 6. Discuss any Projected Surpluses



Jahuary 24, 2019

# Questions and Answers!



### Resolution 19-02

### A RESOLUTION DECLARING THE INTENT OF HAMBLEN COUNTY, TENNESSEE (THE "ISSUER"), TO REIMBURSE ITSELF FOR CERTAIN EXPENDITURES RELATING TO SCHOOL IMPROVEMENT PROJECTS WITH THE PROCEEDS OF BONDS TO BE ISSUED BY THE ISSUER.

WHEREAS, it is the intention of the County Commission of Hamblen County, Tennessee (the "Issuer") to provide for the acquisition, construction and equipping of school facilities; and

WHEREAS, it is the intention of the County Commission of the Issuer to pay all or a portion of the costs associated with said activities by the sale of tax-exempt bonds of the Issuer; and

WHEREAS, it is anticipated that it will be necessary to make expenditures in payment of said costs prior to the issuance of said bonds; and

WHEREAS, the County Commission of the Issuer wishes to state its intentions with respect to reimbursements for said expenditures from tax-exempt bond proceeds in accordance with the requirements of final regulations applicable thereto promulgated by the United States Department of the Treasury;

NOW, THEREFORE, BE IT RESOLVED by the County Commission of Hamblen County, Tennessee, as follows:

Section 1. It is reasonably expected that the Issuer will reimburse itself for certain expenditures made by the Issuer in connection with the acquisition, construction and equipping of school facilities, and legal, fiscal, administrative, architectural and engineering costs incident to the foregoing. The Issuer intends to reimburse all or a portion of such expenditures by issuing its tax-exempt school bonds.

Section 2. The maximum principal amount of bonds expected to be issued to finance the activities hereinabove described is not to exceed \$ 12,000,000.

Section 3. This resolution shall be placed in the minutes of the County Commission and shall be made available for inspection by the general public at the office of the Issuer.

Section 4. It is the Issuer's reasonable expectation that it will reimburse the original expenditures from the proceeds of bonds or other debt obligations.

Section 5. This resolution constitutes a declaration of official intent under Treas. Reg. §1.150-2.

Section 6. All resolutions or parts of resolutions in conflict herewith are hereby repealed, and this resolution shall be in immediate effect from and after its adoption.

Chairman of the County Commission

ATTEST:

County Clerk (STATE OF TENNESSEE ) (COUNTY OF HAMBLEN )

I, Penny Petty, certify that I am the duly qualified and acting County Clerk of Hamblen County, Tennessee, and as such official I further certify that attached hereto is a copy of excerpts from the minutes of a regular meeting of the governing body of the County held on January 24, 2019; that these minutes were promptly and fully recorded and are open to public inspection; that I have compared said copy with the original minute record of said meeting in my official custody; and that said copy is a true, correct and complete transcript from said original minute record insofar as said original record relates to the matters set forth therein.

WITNESS my official signature and seal of said Issuer this \_\_\_\_ day of January, 2019.

/s/ County Clerk

(SEAL)

Resolution 19-02 Page 2



EDUCATION COMMITTEE

Bobby Haun Chairman

Randy DeBord Vice-Chairman

Howard Shipley Ex-Officio

> Jeff Akard Member

Chris Cutshaw Member

Thomas Doty Member

> Tim Goins Member

Tim Horner Member

Joe Huntsman, Sr. Member

Louis "Doe" Jarvis Member

> Scotty Long Member

Wayne NeSmith Member

> Jim Stepp Member

Taylor Ward Member Hamblen County Government EDUCATION COMMITTEE

Monday, January 14, 2019 Large Courtroom – Hamblen County Courthouse

### AGENDA

1. Call to Order - Chairman Bobby Haun

2. Visitors Wishing to Address the Committee – Chairman Bobby Haun (Visitors will be allotted 5 minutes to speak)

Old Business – Chairman Bobby Haun

 West High Rennovations – Hamblen County Director of Schools Dr. Jeff Perry

New Business – Chairman Bobby Haun
 a. None

5. Items of Interest (No Action Nedessary) - Chairman Bobby Haun a. None

6. Adjournment - Chairman Bobby Haun



DR. JEFF PERRY Superintendent

#### BOARD OF EDUCATION

Shahin Assadnia

Carolyn Clawson

Joe Gibson, Jr.

Roger Greene

James Grigsby

Janice Haun

Clyde Kinder

### HAMBLEN COUNTY DEPARTMENT OF EDUCATION

210 East Morris Boulevard Morristown, Tennessee 37813 Phone (423) 586-7700 • Fax (423) 586-7747

The mission of Hamblen County Schools is to educate students so they can be challenged to successfully compete in their chosen fields.

#### CAPITAL FINANCE STATEMENT January 8, 2018

The Hamblen County Board of Education formally expresses appreciation for the Hamblen County Commission's and County Mayor's support of the school system. The Board of Education understands that the Commission has demonstrated a level of support for our capital building program but that there may be some concerns about specific elements of the program. The Hamblen County Board of Education and the Office of the Superintendent are firmly committed to the following:

First, we fully understand that we serve the citizens of Hamblen County and that a significant portion of the tax revenue is already allocated to our school system. We are highly committed to being good stewards of all monies appropriated to the school system, and we will be vigilant in our efforts to spend all revenue in an appropriate and prudent manner.

Second, it is our firm belief that any major capital building project is a joint partnership between the Board of Education and the County Commission. It is essential that the superintendent maintain consistent communication with the Commission and Mayor; therefore, the superintendent will provide a monthly update to the Commission/Mayor on all capital building programs and will answer any questions or concerns the Commission/Mayor may have. The entire process from the development of bid specifications to the ribbon cutting will be open, honest, and transparent. The Commission/Mayor will clearly know the scope of the project, what is included in the original bid, and what constitutes the final project.

Third, each update will contain specific information to help keep the Commission/Mayor informed. The superintendent will provide an update on the schedule of work, a description of any significant issues or concerns, an analysis of the draw-down schedule (how much money has been spent each month), and any change orders which may become necessary.

Fourth, the superintendent will do all he can to ensure that accurate cost estimates are obtained before the project is approved. This will enable the Commission/Mayor to more effectively plan and budget. However, the superintendent will keep the Commission/Mayor informed throughout the process of any potential deficits or surpluses. All efforts will be made to ensure that the project is completed within budget and there is no need for additional financial requests. It is the job of the superintendent to ensure that there are no deficits. Conversely, the superintendent will notify the Commission/Mayor if there will be a surplus. The superintendent will constantly monitor the process to bring the project under budget through valueengineering, careful planning, and supervision. The superintendent will not expand the scope of work, reallocate any surplus money to other projects, or modify the original project in any manner to expend surplus money. All surplus money will be returned to the Commission unless the Board of Education and the County Commission mutually agree to use any surplus money for additional projects that are legitimate and legally allowed.

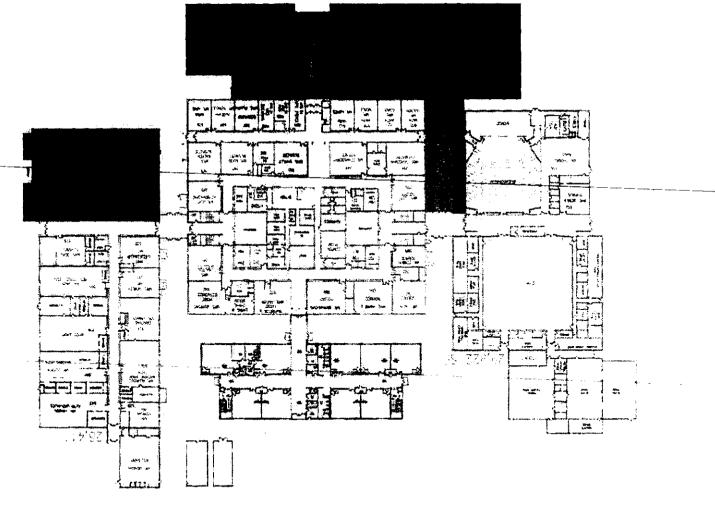
Finally, the superintendent will make himself readily available to the Commission/Mayor for any questions, concerns, or updates that are required or requested. It is the responsibility of the superintendent to serve and to keep both the Commission and the Board of Education informed.


env. Superintendent loe Gibsoh, **Board Chair** rotin Glauson Carolyn Clawson, Board Member Roger Greene, Board Member Shahin Assadnia, Board Member

Jim Grigsby, Board Member

nice Haun, Board Member

Clyde Kinder, Board Member





Morristown, Tennessee

January 24, 2019

### Education Committee- Resolution 19-02 Reimbursement Resolution

Commission Chairman Howard Shipley stated to entertain a motion to approve Resolution 19-02 Reimbursement Resolution at \$495,000. Commissioner Doe Jarvis asked if we have to vote to add the amendment or not. Then Chairman Howard Shipley asked to approve Resolution 19-02 as stated on the board. Then Tim Horner said so moved, seconded by Jim Stepp.

i.

Voting For:			
Jeff Akard Chris Cutshaw	Howard Shipley	!	
Randy DeBord	Jim Stepp		
Thomas Doty Tim Goins	Taylor Ward	İ	
Tim Horner		1	
Voting Against:			
Doe Jarvis			
Scotty Long Wayne NeSmith			
Abrest Debbyl	laum	[	
Absent: Bobby H Joe Huntsman	laun	ļ	
Mating Desced		ł	
Motion Passed.			
7.b.		1	
7.D.		 : t	
		i	
		:	

### Resolution 19-02

### A RESOLUTION DECLARING THE INTENT OF HAMBLEN COUNTY, TENNESSEE (THE "ISSUER"), TO REIMBURSE ITSELF FOR CERTAIN EXPENDITURES RELATING TO SCHOOL IMPROVEMENT PROJECTS WITH THE PROCEEDS OF BONDS TO BE ISSUED BY THE ISSUER.

WHEREAS, it is the intention of the County Commission of Hamblen County, Tennessee (the "Issuer") to provide for the acquisition, construction and equipping of school facilities; and

WHEREAS, it is the intention of the County Commission of the Issuer to pay all or a portion of the costs associated with said activities by the sale of tax-exempt bonds of the Issuer; and

WHEREAS, it is anticipated that it will be necessary to make expenditures in payment of said costs prior to the issuance of said bonds; and

WHEREAS, the County Commission of the Issuer wishes to state its intentions with respect to reimbursements for said expenditures from tax-exempt bond proceeds in accordance with the requirements of final regulations applicable thereto promulgated by the United States Department of the Treasury;

NOW, THEREFORE, BE IT RESOLVED by the County Commission of Hamblen County, Tennessee, as follows:

Section 1. It is reasonably expected that the Issuer will reimburse itself for certain expenditures made by the Issuer in connection with the acquisition, construction and equipping of school facilities, and legal, fiscal, administrative, architectural and engineering costs incident to the foregoing. The Issuer intends to reimburse all or a portion of such expenditures by issuing its tax-exempt school bonds.

Section 2. The maximum principal amount of bonds expected to be issued to finance the activities hereinabove described is not to exceed \$ 12,000,000.

Section 3. This resolution shall be placed in the minutes of the County Commission and shall be made available for inspection by the general public at the office of the Issuer.

Section 4. It is the Issuer's reasonable expectation that it will reimburse the original expenditures from the proceeds of bonds or other debt obligations.

Section 5. This resolution constitutes a declaration of official intent under Treas. Reg. §1.150-2.

Section 6. All resolutions or parts of resolutions in conflict herewith are hereby repealed, and this resolution shall be in immediate effect from and after its adoption.

Adopted and approved this day of January, 2019.


Chairman of the County Commission

ATTEST: County Clerk (STATE OF TENNESSEE) (COUNTY OF HAMBLEN)

I, Penny Petty, certify that I am the duly qualified and acting County Clerk of Hamblen County, Tennessee, and as such official I further certify that attached hereto is a copy of excerpts from the minutes of a regular meeting of the governing body of the County held on January 24, 2019; that these minutes were promptly and fully recorded and are open to public inspection; that I have compared said copy with the original minute record of said meeting in my official custody; and that said copy is a true, correct and complete transcript from said original minute record insofar as said original record relates to the matters set forth therein.

WITNESS my official signature and seal of said Issuer this 24 day of January, 2019.

lerk



January 24, 2019

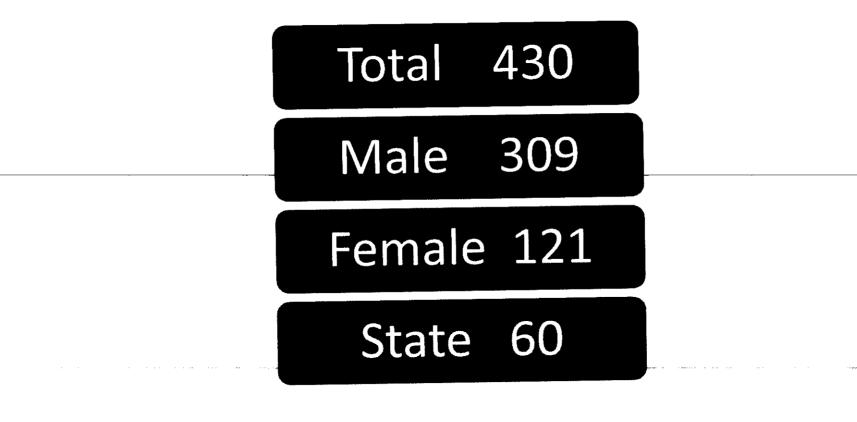
### **Reaffirm Vote to Locate New Jail on Allison Street**

Motion by Thomas Doty, seconded by Wayne NeSmith to reaffirm the decision made by the previous commission to locate the new jail on Allison Street subject to the acceptable outcome of the core drilling.

J. Stepp	YES	vacant	Absent
T. Horner	YES	<b>T. Ward</b>	YES
C. Cutshaw	YES	W. NeSmith	(2) YES
R. Debord	YES	VChairT. Goins	NO
B. Haun	Absent	T. Doty	(M) YES
J. Akard	NO	<b>L. Jarvis</b>	YES
j. Humisman	Absent	Chair H. Shipley	YES
	YES		
S. Long	THE REPAIR AND A DECKNER AND A DECKNER		



# 2018 ADP Jail Population



# Appropriation - \$50,000

	Budgeted	Status
Asbestos Testing	s a chù	Completed
Asbestos Removal	8,000	Compiling 3 quotes
Demolition of 24 Houses	200401010) 200401010)	NVIRUEST TO HOLLSCH VALCES
Preliminary GeoTech Testing	5,000	Compiling 3 quotes
Boundary and Topo Survey	6,000	Musticompile 3 quotes
Balance	\$ 6,100	

January 3, 2019


## Steps to Take Timeline

- Complete "Preliminary" GeoTech Testing of Allison Street
- Remove Asbestos from 2 of 4 Houses
- Demolish 4 Existing Houses East of Allison Street
- Determine Size and Scope of Jail Project
  - Number of Total Beds
  - New Courtroom/Clerk Space
  - Property Needed for Project

## Steps to Take Timeline

- Select Architect
- Determine Whether to Use Project Manager
- Fund Design Phase Through Bidding
- Arrange Financing

January 24, 2019



January 24, 2019

## **Project Manager Duties**

- Coordinates/Oversees Project for County
- Works Closely w/Architect & Contractor
- Can Start w/Design Phase
- Provides On-Site Observation for County
- Attend All Construction Meetings
- Reviews Contractor Pay Applications
- Makes Weekly Reports to County
- Makes Monthly Reports to Commission

### <u>Geotechnical Testing Proposal – GEOServices</u>

Motion by Taylor Ward, seconded by Doe Jarvis to approve proposal from GEOService for geotechnical service for proposed jail site.

J. Stepp	YES	vacant	Allser K
T. Horner	YES	T. Ward	(M) YES
C. Cutshaw	YES	W. NeSmith	YES
R. Debord	YES	VChairT. Goins	YES
		T. Doty	YES
J. Akard	NO	L. Jarvis	(2) NO
l. Huntsman	Absort	Chair H. Shipley	YES
S. Long	YES		
8.b.	Passed (10 YES - 2	2 NO - 0 ABS - 3 Absent)	Majority V

January 11, 2019

Hamblen County Office of the Mayor 511 West Second North Street Morristown, Tennessee 37814

ATTENTION: Mr. Bill Brittain, County Mayor bbrittain@co.hamblen.tn.us Subject: PROPOSAL FOR PRELIMINARY GEOTECHNICAL EXPLORATION Hamblen County Jail Project Morristown, Tennessee GEOServices Proposal No. 11-19024

Dear Mr. Brittain:

GEOServices, LLC is pleased to provide you with our proposal for preliminary geotechnical services for the subject project. This proposal provides our understanding of the scope of services to be performed, an estimate of fees, proposed schedule, and establishes contractual agreements. Our Agreement for Services is attached to this proposal and is incorporated as a part of this proposal.

### **PROJECT INFORMATION**

Project information was provided during a meeting with you on January 10, 2019. We were also provided conceptual drawings showing the various alternatives for the project.

The project will consist of the construction of a new Hamblen County Jail and Justice Center. The provided information indicates that the new complex will include provisions for 480 jail beds, two courtrooms, a multipurpose room, clerk's office, judge's chambers and meeting rooms. Presently, two concepts are being evaluated for the project. Concept 1 includes the construction of a new three-story. concrete framed structure on a site located south of the existing Justice Center. This site is generally bounded to the west by Allison Street, to the east by Esco Way, and to the south

by West 3<sup>rd</sup> North Street. We understand Hamblen County presently owns the property associated with the Concept 1 alternative.

The Concept 1 site is presently occupied by residential structures and associated outbuildings to the west and south, with the remaining portion of the site covered by grasses and mature to sampling trees. Site grades slope downward from south to north across this site, with an estimated topographic relief of about 10 to 20 feet across the site.

Concept 2 includes the construction of a two-story, concrete-framed structure in the area south of the existing Justice Center extending westward into Allison Street and the adjacent properties to the west. We understand that Hamblen County does not presently own the properties in the area west of Allison Street and east of North Jackson Street where the Concept 2 structures may be located. The area between Allison Street and North Jackson Street is presently occupied by one to two-story commercial buildings and the Morristown Emergency Rescue Squad building. Site grades in the western portion of the Concept 2 site area slope downward from south to north, with an estimated topographic relief of about 10 feet.

The project is in the preliminary design phase and detailed information regarding structural locations, types, or finished grades has not yet been determined. Based on our experience with similar construction, we anticipate maximum column and continuous wall foundation loads will range from 150 to 300 kips and 4 to 6 kips per linear foot, respectively, depending upon the final structural design.

The purpose of this preliminary geotechnical exploration is to generally characterize the site subsurface conditions and assess the suitability of the site for future development. When specific project details concerning building locations and the foundation loads and site grades are developed, subsequent and more detailed exploration and analysis will be necessary to provide the final geotechnical design parameters.

### COMPANY INFORMATION AND PREVIOUS EXPERIENCE

GEOServices, LLC is a Geotechnical Engineering, Construction Materials Testing (CMT), and Environmental firm with headquarters in Knoxville Tennessee and affiliate offices in Nashville, Cleveland and Kingsport. The Knoxville office is located in the Hardin Valley area of west Knox County, about 20-minutes from downtown Knoxville. Our Knoxville staff has been providing engineering and testing services for over 25 years and have established GEOServices as one of the leading geotechnical engineering and construction material testing firms in the region.

We provide professional engineering and construction related consulting services to both the private and public sectors. Our work in the public sector includes past and ongoing support of projects with local, state and federal agencies. We have provided engineering and testing services for many of the local government agencies in and surrounding Knox County, including Hamblen, Blount, Loudon, Sevier, and many others. We have supported projects managed by the Department of Energy, United States Army Corps of Engineers, Federal Highway Administration, the Tennessee Valley Authority, Tennessee Department of Environment and Conservation, and Tennessee Department of Transportation.

Our dedicated team of professionals and technical specialists provide high quality services. Of the more than 140 employees within GEOServices, approximately one-fourth of these are located in the Knoxville office. These individuals consist of licensed professional engineers and geologists, specialized environmental scientists, and certified and experienced field and laboratory technicians – all backed up by a dedicated administrative staff.

Geotechnical engineering encompasses the sampling and analysis of soil and rock materials, and their evaluation in real world settings to provide physical properties and parameters for the design and construction of civil structures. GEOServices staff of Licensed Professional Engineers, Professional Geologists and degreed staff professionals are well prepared and highly experienced in addressing geotechnical issues for a broad spectrum of private and public projects. From singlefamily residential developments to multi-million dollar industrial sites, and from local municipalities to major federal government projects our staff has successfully completed and continue to perform simple to complex geotechnical projects. GEOServices has performed services for numerous justice facilities in the East Tennessee area including:

- Monroe County Justice Center
- Loudon County Jail Expansion
- Anderson County Jail Expansion
- Robertson County Jail
- Bledsoe County Correctional Complex
- Putnam County Justice Center
- Claiborne County Justice Center

### PRELIMINARY GEOTECHNICAL SERVICES

We propose to explore the site subsurface conditions by drilling twelve (12) soil test borings at accessible locations within the Concept 1 and Concept 2 site areas. The attached Figure 1 shows the approximate proposed boring locations.

We propose to drill seven (7) of the selected borings to depths of 30 feet below the existing ground surface. These borings will be drilled to the assigned depths, or auger refusal, whichever is first encountered. We propose to drill five (5) of the selected borings to auger refusal, which we have assumed will be encountered at an average depth of 50 feet. The maximum total soil test boring footage for the project is estimated as 460 linear feet. Standard Penetration Tests (SPT) will be performed at  $2\frac{1}{2}$ -foot intervals in the upper 10 feet and at 5 foot intervals thereafter. Rock coring, to explore auger refusal materials, is not included in our scope of services. The borings will be backfilled with soil cuttings prior to leaving the site.

The soil samples will be returned to our laboratory where they will be reviewed by a member of our professional staff to visually classify the soils and to select representative samples for testing. Laboratory testing of selected soil samples may include moisture content determinations, Atterberg limits, and unconfined compressive strength testing.

Our services will culminate with a written preliminary report prepared by a geotechnical engineer or project staff professional under the review of a senior engineer licensed in Tennessee. The report will provide a summary of the subsurface conditions encountered in the test borings and present preliminary geotechnical recommendations, including:

- The laboratory test results.
- Figures showing the site location and approximate boring locations.
- The graphical boring logs showing vertical sections, including the boring number and the visual-manual soil classification according to the Unified Soil Classification System identified with the appropriate letter symbol for each soil type.
- A description of the existing site surface conditions and summary of the subsurface conditions encountered in the borings.
- A discussion of the site geology, including a discussion of the potential for sinkhole development.
- The soil nature and origin, including changes resulting from man's activities and stream erosion/deposition.
- Preliminary recommendations for soil related construction including site preparation, fill construction and the suitability of the site soils for reuse as new fill.
- Unsatisfactory soil conditions and preliminary remedial measures.
- A discussion of anticipated difficult excavation conditions.
- Our preliminary foundation support recommendations for the proposed structures including a discussion of shallow foundations (with allowable bearing pressures and the associated estimated settlements), soil improvement alternatives and deep foundation alternatives, as appropriate.
- Preliminary evaluation of the Seismic Site Class Definition from the International Building Code (SPT N-value method).
- Recommendations for the required additional geotechnical exploration to be performed once the project plans have been further refined.

### FEES

Based on the scope of services described above, the lump sum cost to perform the preliminary geotechnical exploration, including the proposed 460 feet of soil test borings, will be **\$9,000**. Should conditions be encountered such that additional services appear to be in the best interest of the project, we would contact you with our recommendations prior to proceeding with services beyond the scope of this proposal.

SCHEDULE

Based on our current schedule, we are prepared to initiate our geotechnical services upon receipt of your written authorization to proceed. Per Tennessee law, a three-day utility clearance period is required before any excavation or drilling can location of public utilities; private utility location will be the responsibility of the owner. We anticipate that the field exploration will be completed in about three working days. Verbal preliminary information can be provided at the subsurface report will be submitted approximately 15 working days after completion of the field exploration.

### CONTRACTUAL AGREEMENTS

GEOServices Agreement for Services is attached and is incorporated as a part of this proposal. Our Agreement for Services is attached and is incorporated as a part of this proposal. Please indicate your acceptance of our proposal by signing and returning one copy to our office.

### CLOSING

Again, thank you for the opportunity to be of service to you on this project. If you should have any questions, or need any further information, please do not hesitate to contact us.

Sincerely, GEOServices, LLC

Matthew B. Haston, P.E. Senior Geotechnical Engineer

Attachments:

Figure 1 Agreement for Services Form

spipe

W. Ros Kingery III, P.E. Vice President





## AGREEMENT FOR SERVICES

Date: Januai	ry 11, 2019	Job Number	:
GEOServices (hereafter Co	s, LLC	Client Name (hereafter Cl	: Hamblen County lient)
Address:	2561 Willow Point Way	Address:	511 West Second North Street
City: State:	Knoxville Tennessee Zip: 37931	City: State:	Morristown Tennessee Zip:37814
Telephone:	865.539.8242	Telephone:	
Fax:	865.539.8252	Fax	
Email: <u>rkingery@geoservicesllc.com</u>		Email:	bbrittain@co.hamblen.tn.us
		PROJECT	3

Hamblen County Jail Project Project Name:

Project Location: Morristown Tennessee

### SERVICES TO BE RENDERED

is incorporated into this Agreement For Services. This Dated: January 11, 2019 Proposal Number: 11-19024 Agreement For Services is incorporated into the above Proposal.

VITNESSETH: WHEREAS, Client desires to contract with Consultant to furnish Services to Client's project identified above.

WHEREAS, Consultant is engaged in the business of providing Services and related labor, materials, and equipment. (Herein individually and collectively referred to as Services.)

NOW, THEREFORE, in consideration of the Mutual Covenants and Promises included herein, Client and Consultant agree as follows:

- OFFER ACCEPTANCE: Client hereby accepts Consultant's offer to provide Services as described in Consultant's proposal for 1. Services referenced under "SERVICES TO BE RENDERED" and agrees that such Services and any additional Services authorized by Client shall be governed by this Agreement. If Client requests Consultant to start performing Services prior to receipt of this Agreement, Client agrees that Consultant's beginning of performance is based on reliance that Client will accept and execute this Agreement for Services. If Client requests Consultant to start performing Services prior to the execution of this Agreement For Services by the Client, then such request is an acceptance of this Agreement for Services to the same extent as if Client had executed this Agreement. Should Client choose to accept this Agreement for Services through the use of a Purchase Order, all preprinted terms and conditions on Client's purchase order are inapplicable to this Agreement as this Agreement is for Services that are not compatible with purchase order agreements. Unless this offer is previously accepted, it will be withdrawn automatically at 5:00 pm EST, ninety (90) days from the date of issue.
- CONTRACT DOCUMENTS: "Contract Documents" shall mean this document as well as the proposal listed under "SERVICES TO 2 BE RENDERED" each of which is incorporated into the other.
- 3. PAYMENT: Client will pay Consultant for Services and expenses in accordance with the Contract Documents. If prices for Services are not established under SERVICES TO BE RENDERED then the current fee schedule in effect for the location providing the Services shall be used as the amount to be paid by Client for Services provided. Consultant will submit progress invoices to Client monthly and a final invoice upon completion of its Services. Payment is due upon receipt of the invoice unless otherwise agreed to in writing prior to the submittal of the invoice. Invoices are past due 30 calendar days after the date of the invoice. Past due amounts are subject to a late payment fee of one and one-half percent per month (18 percent per annum) or the highest amount allowed by applicable law on the outstanding balance, whichever is less. Attorney's fees and other costs incurred in collecting past due amounts shall be paid by Client. The Client's obligation to pay under this Agreement is in no way dependent upon the Client's ability to obtain financing, payment from third parties, approval of governmental or regulatory agencies, or upon the Client's successful completion of the Project. Consultant shall be paid in full for all Services rendered under this Agreement, including any additional Services authorized by Client in excess of those stated in this Agreement.

Without incurring any liability to the Client, Consultant may either suspend or terminate this Agreement if Client fails to pay any undisputed invoice amounts within 60 calendar days of the invoice date, or if Client states its intention not to pay forthcoming invoices. Such suspension or termination will not waive any other claim Consultant may have against Client. Following such suspension or termination, Consultant may resume work by mutual agreement with Client after payment by Client of all outstanding invoiced amounts and collection expenses. In case of such suspension or termination, Client waives all claims for damages or delay as a result of such suspension or termination.

Any invoices that are not paid within thirty (30) calendar days of Client's receipt of letter from Consultant demanding payment of the invoices or a collection action notification by an attorney or collection agency shall constitute a release of Consultant by Client from any all claims whatsoever, including, but not limited to, tort or contractual claims which Client may have against Consultant for Services performed under said invoice(s).

- 4. STANDARD OF CARE: Consultant and its agents, employees and subcontractors shall endeavor to perform Services for Client using that degree of care and skill ordinarily exercised, under similar circumstances, by others ordinarily providing Services in the same or similar locality as the project at the time Services are provided. In the event any portion of the Services fails to substantially comply with this standard of care obligation and Consultant is promptly notified in writing prior to one year after completion of such portion of the Services, Consultant will reperform such portion of the Services, or if re-performance is impractical, Consultant will refund the amount of compensation paid to Consultant for such portion of the Services. THE REMEDIES SET FORTH HEREIN ARE EXCLUSIVE. This STANDARD OF CARE is in lieu of all other warranties and standards of care, expressed or implied, is made or intended by this Agreement, or by the proposal, by oral communications, or by any representations made regarding the Services included in this Agreement.
- LIMITATION OF LIABILITY: CONSULTANT AND CLIENT MUTUALLY AGREE THAT THE SERVICES PROVIDED PURSUANT 5 TO THIS AGREEMENT INVOLVE RISKS OF LIABILITY WHICH CANNOT BE ADEQUATELY COMPENSATED FOR BY THE PAYMENTS CLIENT WILL MAKE UNDER THIS AGREEMENT. THEREFORE, THE TOTAL CUMULATIVE LIABILITY OF CONSULTANT, ITS AGENTS, EMPLOYEES, AND SUBCONTRACTORS WHETHER IN CONTRACT, TORT INCLUDING NEGLIGENCE (WHETHER SOLE OR CONCURRENT), PROFESSIONAL ERRORS OR OMISSIONS, BREACH OF WARRANTY (EXPRESS OR IMPLIED), NEGLIGENT MISREPRESENTATION, AND STRICT LIABILITY, OR OTHERWISE ARISING OUT OF, CONNECTED WITH, OR RESULTING FROM THE SERVICES PROVIDED PURSUANT TO THIS AGREEMENT SHALL NOT EXCEED THE TOTAL FEES PAID BY CLIENT OR FIFTY THOUSAND DOLLARS, WHICHEVER IS GREATER. CLIENT AGREES THAT PAYMENT OF THE LIMIT OF LIABILITY AMOUNT IS THE SOLE REMEDY TO THE EXCLUSION OF ALL OTHER REMEDIES AVAILABLE FOR THE TOTAL CUMULATIVE LIABILITY OF CONSULTANT, ITS AGENTS, EMPLOYEES, AND SUBCONTRACTORS ARISING OUT OF, CONNECTED WITH OR RESULTING FROM THE SERVICES PROVIDED PURSUANT TO THIS AGREEMENT. AT ADDITIONAL COST, CLIENT MAY OBTAIN A HIGHER LIMIT OF LIABILITY PRIOR TO COMMENCEMENT OF SERVICES. THE ADDITIONAL COST IS COMPENSATION TO CONSULTANT FOR INCREASING THE CONSULTANT'S LIMIT OF LIABILITY. THE ADDITIONAL COST IS NOT AN INSURANCE COST. THE HIGHER LIMIT OF LIABILITY APPLIES ONLY IF MUTUALLY AGREED TO IN WRITING BY CONSULTANT AND CLIENT AT THE TIME CLIENT ACCEPTS THIS AGREEMENT FOR SERVICES AND THE ADDITIONAL COST PAID WITHIN SEVEN DAYS OF THE DATE OF THE MUTUAL AGREEMENT TO INCREASE THE LIMIT OF LIABILITY.
- DISCLAIMER OF CONSEQUENTIAL DAMAGES: In no event shall Consultant or Client be liable to the other for any special, indirect, incidental or consequential loss or damages, including, but not limited to, lost profits and loss of use rising from or related to Services provided by Consultant.
- 7. REPORTS: In connection with the performance of the Services, Consultant shall deliver to Client one or more reports or other written documents reflecting Services provided and the results of such Services. All reports and written documents delivered to Client are instruments reflecting the Services provided by Consultant pursuant to this Agreement and are made available for Client's use subject to the limitations of this Agreement. Instruments of Service provided by Consultant to Client pursuant to Client pursuant to this Agreement are provided for the exclusive use of Client, and Client's agents and employees for the Project and are not to be used or relied upon by third parties or in connection with other projects. Subject to the authorized use of Client, and Client's agents, all original data gathered by Consultant and work papers produced by Consultant in the performance of or intrinsic to the Services included in the Services are, and shall remain, the sole and exclusive property of Consultant. Unless a shorter period is stated in the Instrument of Service, all Instruments of Service provided pursuant to this Agreement will be valid for a period of three years from the date of this Agreement after which the Instruments of Service are void and can no longer be used or relied upon by anyone for any purpose whatsoever. The period for which an Instrument of Service is valid may be extended by mutual written consent of the Consultant and Client.

Documents that may be relied upon by Client are limited to the printed copies (also known as hardcopies) that are signed or sealed by Consultant. Files in electronic media format of text, data, graphics or of other types that are furnished by Consultant to Client are only for the convenience of Consultant and Client. Any conclusion or information obtained or derived from such electronic files will be at the Client's or other user's sole risk. Data stored in electronic format can deteriorate otherwise. Consultant shall not be responsible to maintain documents stored in electronic media.

Consultant shall not be responsible for any alterations, modifications, or additions made in the electronic data by the Client or any reuse of the electronic data by the Client or any other party for this project or any other project without Consultant's written consent. Client shall indemnify, and hold Consultant harmless against any claims, damages or losses arising out the reuse of the electronic data without Consultant's consent or arising out of alterations, modifications, or additions to the electronic data made by anyone other than Consultant.

Any Instruments of Service, including reports, generated as part of this Agreement are intended solely for use by Client and shall not be provided to any other person or entity without Consultant's written authorization. To the fullest extent permitted by law, Client shall indemnify and hold harmless Consultant from and against any action or claim brought by any person or entity claiming to rely on the information or opinions contained in the Instrument of Service without Consultant's written authorization.

- **SAFETY:** Consultant specifically disclaims any authority or responsibility for general job safety and for the safety of persons who are not employed by Consultant. Should Client, or third parties, be conducting activities on the Site, then each shall have responsibility for their own safety and compliance with applicable safety requirements. Field Personnel: The presence of Consultant's field personnel, either full-time or part-time, may be for the purpose of providing project administration, assessment, observation or field testing of specific aspects of the project as authorized by Client. Should Client retain the Services of a Contractor(s) for the project, Consultant is not responsible in any way whatsoever for the supervision or direction of the work of the Contractor(s), its' employees or agents. The presence of Consultant's field personnel for project administration, assessment, observation or testing shall not relieve the Contractor(s) of his responsibility for performing work in accordance with the project plans and specifications. If a Contractor (not a subcontractor of Consultant) is involved in the project, Client agrees, in accordance with generally accepted construction practices, that the Contractor will be solely responsible for working conditions on the jobsite, including safety of all persons and property during performance of the work, and compliance with OHSA regulations. These requirements will apply continuously and will not be limited to normal working hours. It is agreed that Consultant will not be responsible for job or jobsite safety on the project, other than for Consultant's employees and subcontractors, and that Consultant does not have the duty or right to stop the work of the Contractor.
- 9. CONFIDENTIALITY: Subject to any obligation Consultant may have under applicable law or regulation, Consultant will endeavor to release information relating to the Services only to its employees and subcontractors in the performance of the Services, to Client's authorized representative(s) and to persons designated by the authorized representative to receive such information.
- 10. SAMPLES: Unless otherwise requested, test specimens or samples will be disposed of immediately upon completion of tests and analysis. Upon written request, Consultant will retain samples for a mutually acceptable storage dharge and period of time. In the event that samples contain or may contain hazardous materials, Consultant shall, after completion of testing and at Client's expense, return such samples to Client or make samples available for disposal by Client's agent. Client recognizes and agrees that Consultant is acting as a bailee and at no time assumes title to said samples.
- 11. REPRESENTATIONS OF CLIENT: Client warrants and covenants that sufficient funds are available or will be available upon receipt of Consultant's invoice to make payment in full for the Services rendered by Consultant. Client warrants that all information provided to Consultant regarding the project and project location are complete and accurate to the best of Client's knowledge.
- CLIENT OBLIGATIONS: Client agrees to furnish Consultant, its agents, employees, and subcontractors a right-of-entry and any authorizations needed for Consultant to enter onto the project site to perform the Services included in this Agreement. Consultant will take reasonable precautions to minimize damage to the Project Site from Consultant's activities and use of equipment. Client recognizes that the performance of the Services included in this Agreement may cause alteration or damage to the site. Client accepts the fact that this is inherent in the work and will not look to Consultant for reimbursement or hold Consultant liable or responsible for any such alteration or damage. Should Client not be owner of the property, then Client agrees to notify the owner of the aforementioned possibility of unavoidable alteration and damage and to indemnify, and hold harmless Consultant against any claims and claims related costs including attorney's fees by the owner or persons having possession of the site through the owner which are related to such alteration or damage.
- 13. UTILITIES: Client agrees to disclose the identity of all utilities serving the Project Site and the presence and accurate location of hidden or obscure man-made objects known to Client relative to field tests or boring locations. Client agrees to indemnify and hold harmless Consultant from all claims, suits, losses, personal injuries, death, and property liability including costs and attorney's fees resulting from damage or injury to utilities or subterranean structures (pipes, tanks, etc.) arising from the performance of Consultant's Services when the existence of such are not called to Consultant's attention or the location not correctly identified in information furnished Consultant.
- 14. CERTIFICATIONS: Client agrees not to require that Consultant execute any certification with regard to work performed, tested or observed under this Agreement unless : 1) Consultant believes that it has performed sufficient work to provide a sufficient basis to issue the certification; 2) Consultant believes that the work performed, tested or observed meets the criteria of the certification; and 3) Consultant has reviewed and approved in writing the exact form of such certification prior to execution of this Agreement. Any certification by Consultant is limited to an expression of professional opinion based upon the Services performed by the Consultant, and does not constitute a warranty or guarantee, either expressed or implied.
- 15. FAILURE TO FOLLOW RECOMMENDATIONS: The Client agrees that it would be unfair to hold the Consultant liable for problems that may occur if the Consultant's recommendations are not followed. Accordingly, the Client waives any claim against the Consultant, and agrees to indemnify, and hold harmless the Consultant from any claim or liability for injury or loss that results from failure to implement the Consultant's recommendations or from implementation of the Consultant's recommendations in a manner that is not in strict accordance with them.

#### . TERMINATION:

For Convenience - Upon written notice, Client or Consultant may terminate the performance of any further Services included in this Agreement if the terminating party determines termination is in the terminating party's interest. Upon dispatch or receipt of the

termination notice, Consultant shall stop work on all Services included in this Agreement and deliver any Instruments of Service complete at that time to Client and Client shall pay Consultant within 30 days for all Services performed up to the dispatch or receipt of the termination notice. Upon Termination for Convenience, Consultant and Client shall have no further rights or remedies other than those included in this paragraph.

- For Cause –In the event of material breach of this Agreement, the party not breaching the Agreement may terminate it upon 10 days written notice delivered or mailed to the other party, which notice must identify the material breach. The Agreement may not be terminated for cause if the breaching party cures the breach within ten days of receipt of the written notice. Upon Termination for Cause, Consultant shall stop work on all Services included in this Agreement and deliver any instruments of service complete at that time to Client and Client shall pay Consultant within 30 days for all Services performed up to the termination. Upon Termination for Cause, Consultant and Client shall have no further rights or remedies other than those included in this paragraph.
- 17. UNFORESEEN CONDITIONS OR OCCURRENCES: If, during the performance of service hereunder, any unforeseen hazardous substance, material, element or constituent or other unforeseen conditions or occurrences are encountered which, in Consultant's judgment significantly affects or may affect the services, the risk involved in providing the Services, or the recommended scope of Services, Consultant will notify Client thereof. Subsequent to that notification, Consultant may: (a) If practicable, in Consultant's judgment and with approval of Client, complete the original scope of Services and the estimate of charges to include the previously unforeseen conditions or occurrences, such revision to be in writing and signed by the parties and incorporated herein; or (c) Terminate the Services effective on the date of notification pursuant to the terms of TERMINATION FOR CONVENIENCE. Client is responsible for reporting any releases of hazardous substances to appropriate government agencies as required by law. Client waives any claim against Consultant and will indemnify and hold Consultant harmless from any claim, injury or loss arising from the discovery of unforeseen hazardous substances.
- 18. FORCE MAJEURE: Neither party shall be deemed in default of this Agreement to the extent that any delay or failure in the performance of an obligation (other than the payment of money) results from any causes beyond its reasonable control and without its fault or negligence. For this purpose, such acts or events shall include, but are not limited to, storms, floods, usually severe weather, epidemics, civil disturbances, war, riot, strikes, lockbuts or other industrial disturbances, and inability within reasonable diligence to supply personnel, information or material to the project. In the event that such acts or events occur, it is agreed that both parties shall attempt to overcome all difficulties arising and to resume as soon as reasonably possible the normal pursuit and schedule of the Services covered by this Agreement. The time for performance shall be extended for a period equal to the delay.
- 19. INSURANCE: Consultant shall maintain at its own expense Professional Liability Insurance with limits of \$1,000,000. A certificate can be issued upon request identifying details and limits of coverage.
- 20. INDEMNITY: Client agrees to indemnify, and save harmless Consultant, its agents, employees, and subcontractors from and against any and all losses, liabilities, and costs and expenses of every kind (including cost of defense, investigation, settlement, and reasonable attorney's fees), which Consultant, its agents, employees, and subcontractors may incur, become responsible for, or pay out as a result of bodity injuries (including death) to any person, damage to any property, or both, to the extent caused by Client's negligence or willful misconduct. Subject to the Limitation of Liability in Article 5, Consultant agrees to indemnify, and save harmless Client from and against any and all losses, liabilities, and costs and expenses of every kind (including cost of defense, investigation, settlement, and reasonable attorney's fees) which Client may incur, become responsible for, or pay out as a result of bodily injuries (including cost of defense, investigation, settlement, and reasonable attorney's fees) which Client may incur, become responsible for, or pay out as a result of bodily injuries (including cost of defense, investigation, settlement, and reasonable attorney's fees) which Client may incur, become responsible for, or pay out as a result of bodily injuries (including death) to any person, damage to any property, or both, to the extent caused by Consultant's negligence or willful misconduct. Subject to the Limitation of Liability in Article 5, Client and Consultant shall, in the event of liability arising out of their joint negligence or willful misconduct indemnify, and save harmless each other in proportion to their relative degree of fault.
- 21. DISPUTE RESOLUTION: Consultant may in Consultant's sole discretion pursue collection of past due invoices by litigation in a court of competent jurisdiction. Other than Consultant's collection of past due invoices, in the event of a dispute between Consultant and Client with regard to any matter arising out of or related to this Agreement, the Parties will use their best efforts to resolve the dispute amicably within fifteen (15) calendar days. If the dispute cannot be settled arhicably, the Parties agree that the dispute shall be subject to mediation in accordance with the mediation rules of the American Arbitration Association or similar Dispute Resolution organization. Mediation in good faith shall be a condition precedent to the institution of legal or equitable proceedings by either party. Once a party files a request for mediation with the other party and with the American Arbitration Association, or similar Dispute Resolution organization, the parties agree to commence such mediation within thirty (30) days of the filing of the request. The costs of such mediation shall be borne equally by both parties. If the dispute is not resolved after such mediation, then the dispute shall be resolved by litigation in a court of competent jurisdiction.
- 22. CAPTIONS AND HEADINGS: The captions and headings throughout this Agreement are for convenience and reference only, and the words contained therein shall in no way be held or deemed to define, limit, describe, modify, or add to the interpretation, construction, or meaning of any provision of or scope or intent of this Agreement.
- 23. SEVERABILITY: If any provision of this Agreement, or application thereof to any person or circumstance, shall to any extent be invalid, then such provision shall be modified if possible, to fulfill the intent of the parties as reflected in the original provision, the remainder of this Agreement, or the application of such provision to persons or circumstances other than those as to which it is held invalid, shall not be affected thereby, and each provision of this Agreement shall be valid and enforced to the fullest extent permitted by law.

- 24. ASSIGNMENT AND SUBCONTRACTS: Neither party may assign this Agreement, in whole or in part, without the prior written consent of the other party, except for an assignment of proceeds for financing purposes. Consultant may subcontract for the Services of others without obtaining Client's consent if Consultant deems it necessary or desirable to have others perform Services.
- 5. NO WAIVER: No waiver by either party of any default by the other party in the performance of any provision of this Agreement shall operate as or be construed as a waiver of any future default, whether like or different in character.
- 26. LAW TO APPLY: The validity, interpretation, and performance of this Agreement shall be governed by and construed in accordance with the laws of the state in which the project is located.

CONSULTANT HEREBY ADVISES CLIENT THAT ITS PERFORMANCE OF THIS AGREEMENT IS EXPRESSLY CONDITIONED ON CLIENT'S ASSENT TO THE TERMS AND CONDITIONS DETAILED HEREIN.

ENTIRE AGREEMENT – This Agreement represents the entire understanding and agreement between the parties hereto relating to the Services and supersedes any and all prior negotiations, discussions, and Agreements, whether written or oral, between the parties regarding same.

TO THE EXTENT that any additional or different Provisions conflict with the Provisions of this Agreement, the Provisions of this Agreement shall govern. No amendment or modification to this Agreement or any waiver of any provisions hereof shall be effective unless in writing, signed by both parties.

IN WITNESS WHEREOF, the parties have caused this Agreement to be executed by their duly authorized representative.

CLIENT:	Hamblen County	CONSULTANT: <u>GEOServices, LLC</u>
BY: DATE:	(Signature) (Print Name / Title)	BY: (Signature) W. Ros Kingery, III, P.E./Vice-President DATE: January 11, 2019
PROP	OSAL NUMBER: 11-19024	
	Faxed signature to t	be treated as original signature
		· ·

### Reimbursement Resolution for the Jail/Justice Center Project to Jail Study Committee

Motion by Taylor Ward, seconded by Chris Cutshaw to approve Resolution 19-03 Reimbursement Resolution for the Jail/Justice Center Project . Then Commissioner Doe Jarvis made a motion, seconded by Wayne NeSmith to amend the Resolution 19-03 from \$35,000,000

down to \$25,000,000

Voting for:

- Jeff AkardDoe JarvisChris CutshawScotty LongRandy DeBordWayne NeSmithThomas DotyHoward ShipleyTim GoinsJim SteppTim HornerTaylor Ward
- Absent: Bobby Haun Joe Huntman Motion Passed.

Then Commission Chairman Howard Shipley said we are back to the original motion as amended.

Motion by Doe Jarvis, seconded by Jim Stepp to approve the original Resolution 19403 with the

Amendment.

Voting for:

Jeff AkardDoe JarvisChris CutshawScotty LongRandy DeBordWayne NeSmithThomas DotyHoward ShipleyTim GoinsJim SteppTim HornerTaylor Ward

Absent: Bobby Haun Joe Huntman

Motion Passed. 7.c.

January 24, 2019

#### Resolution 19-03

A RESOLUTION DECLARING THE INTENT OF HAMBLEN COUNTY, TENNESSEE (THE "ISSUER"), TO REIMBURSE ITSELF FOR CERTAIN EXPENDITURES RELATING TO JUSTICE CENTER/JAIL IMPROVEMENT PROJECTS WITH THE PROCEEDS OF BONDS TO BE ISSUED BY THE ISSUER.

WHEREAS, it is the intention of the County Commission of Hamblen County, Tennessee (the "Issuer") to provide for the acquisition, construction and equipping of corrections facilities; and

WHEREAS, it is the intention of the County Commission of the Issuer to pay all or a portion of the costs associated with said activities by the sale of tax-exempt bonds of the Issuer; and

WHEREAS, it is anticipated that it will be necessary to make expenditures in payment of said costs prior to the issuance of said bonds; and

WHEREAS, the County Commission of the Issuer wishes to state its intentions with respect to reimbursements for said expenditures from tax-exempt bond proceeds in accordance with the requirements of final regulations applicable thereto promulgated by the United States Department of the Treasury;

NOW, THEREFORE, BE IT RESOLVED by the County Commission of Hamblen County, Tennessee, as follows:

Section 1. It is reasonably expected that the Issuer will reimburse itself for certain expenditures made by the Issuer in connection with the acquisition, construction and equipping of corrections facilities, and legal, fiscal, administrative, architectural and engineering costs incident to the foregoing. The Issuer intends to reimburse all or a portion of such expenditures by issuing its tax-exempt general obligation bonds.

Section 2. The maximum principal amount of bonds expected to be issued to finance the activities hereinabove described is not to exceed \$ 25,000,000.

Section 3. This resolution shall be placed in the minutes of the County Commission and shall be made available for inspection by the general public at the office of the Issuer.

Section 4. It is the Issuer's reasonable expectation that it will reimburse the original expenditures from the proceeds of bonds or other debt obligations.

Section 5. This resolution constitutes a declaration of official intent under Treas. Reg. §1.150-2.

Section 6. All resolutions or parts of resolutions in conflict herewith are hereby repealed, and this resolution shall be in immediate effect from and after its adoption.

Adopted and approved this  $2/4^{-4}$  day of January, 2019.

Chairman of the County Commission

ATTEST: County Clerk

STATE OF TENNESSEE )

#### COUNTY OF HAMBLEN)

I, Penny Petty, certify that I am the duly qualified and acting County Clerk of Hamblen County, Tennessee, and as such official I further certify that attached hereto is a copy of excerpts from the minutes of a regular meeting of the governing body of the County held on January 24, 2019; that these minutes were promptly and fully recorded and are open to public inspection; that I have compared said copy with the original minute record of said meeting in my official custody; and that said copy is a true, correct and complete transcript from said original minute record insofar as said original record relates to the matters set forth therein.

WITNESS my official signature and seal of said Issuer this  $24^{\mu}$  day of January, 2019.



County Clerk

Resolution 19-03 page 2

January 24, 2019

## Monthly Checks Approval

Motion by Randy Debord, seconded by Thomas Doty to approve the December 2018 monthly

checks submitted by the County Mayor's office.

	YES		
<b>F. Horner</b>	YES	T. Ward	YES
. Cutshaw	YES	W. NeSmith	YES
R. Debord	(M) YES	VChairT. Goins	YES
T. Moent	âpsenî	T. Doty	(2) Y
J. Akard	YES	L. Jarvis	YE:
	â îse de rê	Chair H. Shipley	YE
S. Long	YES		
9.a.	Passed (12 YES - 0	NO - O ABS - 3 Absent)	Majori

#### COMMISSION ABOPOVAL LISTING MONTHL DIECKS



ACCT	OBJ	NAME	DATE	Check Nbr	Description			Amount Paid
1100	312	Contracts With Private Agencies	2018-12-27	1010263059	Smith, Jerry Allen			100.00
1100	435	Office Supplies	2018-12-27	1010263054	Evans Office Supply Co			12.00
1100	599	Other Charges	2018-12-13	1010262944	Citizen Tribune			255.43
1100		County Commission			*********	Total:	3	367.43
1200	207	Communication	2018-12-06	1010262880	Century Link/Business Services			37.67
1300	307		2018-12-06	1010262929	Verizon Wireless			76.1
1300	307	Communication	2018-12-13	1010262934	AT&T			90.00
1300		Communication Dues And Memberships	2018-12-20	1010263026	Morristown Area Chamber Of Com	merce		140.0
1300	320	·	2018-12-20	1010262997	Canon Solutions America, Inc			227.8
1300	351	Rentals	2018-12-20	1010263032	Pitney Bowes			816.0
1300	351	Rentals	2018-12-06	1010262878	Brittain, William H			101.5
1300	355	Travel	2018-12-20	1010263045	Suntrust Bankcard, NA			12.7
1300	435	Office Supplies	2018-12-27	1010263054	Evans Office Supply Co			19.10
1300	435	Office Supplies	2018-12-06	1010262877	Blossom Shop, The			80.0
1300	599	Other Charges	2018-12-13	1010262944	Citizen Tribune			25.0
1300	599	Other Charges	2018-12-13	1010262949	English Mountain Spring Water			130.0
1300	599	Other Charges	2018-12-13	1010262959	Jersey Girl Diner			2,000.0
1300	599	Other Charges	2018-12-13	1010262967	Morristown Signs, Inc			180.0
d 300	599	Other Charges	2018-12-10	1010263047	-			186.6
a 300	599	Other Charges				Total:	15	4,122.7
<b>၌</b> 300	•••••	County Mayor/Executive						4 000
<b>2</b> 400	331	Legal Services	2018-12-13	1010262939	Capps, Cantwell, Capps & Byrd			1,980.4
1400	331	Legal Services	2018-12-13	1010262978	Taylor Law Firm		_	258.5
1400		County Attorney				Total:	2	2,238.9
51500	007	Communication	2018-12-06	1010262880	Century Link/Business Services			0.8
51500	307	Communication	2018-12-13	1010262934				19.0
51500	307	Communication Legal Notices, Recording And Court Costs	2018-12-20	1010263016				50.0
51500 51500	332	-	2018-12-13	1010262965				10,500.0
51500 51500	334	Maintenance Agreements	2018-12-13	1010262938				117.4
51500 51500	351	Rentals	2018-12-13	1010262954				7.6
	355	Travel	2018-12-20	1010263008				56.0
51500	355	Travel	2018-12-20	1010263012				60.
51500	355	Travel	2018-12-20	1010263033	-			38.
51500	355		2018-12-13		English Mountain Spring Water			10.
51500	435	Office Supplies			-	Total:	10 -	10,860.
51500	•••••	Election Commission		*********				
51600	307	Communication	2018-12-06	1010262880	Century Link/Business Services			1.
51600	435	Office Supplies	2018-12-13	1010262946	Custom Printing			49.
51600	709	Data Processing Equipment	2018-12-27	1010263051			-	1,257.
	100	mener ( ) a a a a de la composition de la compos				Total:	3	1,307.

Return to Regular Calendar

127

#### COMMISSION APPROVAL LISTING MONTHL JECKS



Fund: 10	n Gen	Juna #(101)						
ACCT	OBJ	NAME	DATE	Check Nbr	Description		Am	ount Paid
51720	307	Communication	2018-12-06	1010262880	Century Link/Business Services			5.71 112.20
51720	307	Communication	2018-12-06	1010262929	Verizon Wireless			135.00
51720	320	Dues And Memberships	2018-12-20	1010263046	Suntrust Bankcard, NA			974.20
51720	331	Legal Services	2018-12-13	1010262939	Capps, Cantwell, Capps & Byrd			974.20 98.75
51720	351	Rentals	2018-12-13	1010262938	Canon Solutions America, Inc			98.75 73.93
51720	425	Gasoline	2018-12-13	1010262954	Fuelman			146.28
51720	435	Office Supplies	2018-12-13	1010262932	Acme Printing Company, Inc			575.43
51720	.435	Office Supplies	2018-12-27	1010263054	Evans Office Supply Co			
51720	509	Refunds	2018-12-06	1010262873	Bailey, Adam		· · · · · · · · · · · · · · · · · · ·	1,619.00
51720		Planning				Total:	9	3,740.50
E47E0		Other Contracted Services	2018-12-06	1010262904	McKinney, Robert Paul			550.00
51750	399		2018-12-13		McKinney, Thomas David			800.00
51750 <b>51750</b>	399 	Other Contracted Services Codes Compliance			•	Total:	2	1,350.00
51750		Codes completion initiality and						292.36
51810	307	Communication	2018-12-06	1010262929				821.35
51810	307	Communication	2018-12-13	1010262934	AT&T			630.22
51810	307	Communication	2018-12-13	1010262935				542.50
र्ड्य 810	334	Maintenance Agreements	2018-12-06	1010262927	United Elevator Services LLC			10.00
5ឆ្នា810 558810	334	Maintenance Agreements	2018-12-13	1010262969	Murrell Burglar Alarm Co Inc			60.00
<b>ភ្</b> ៀ810	334	Maintenance Agreements	2018-12-13	1010262984	•	evelopine	frit.	238.64
51810	335	Maintenance And Repair Service - Buildings	2018-12-06	1010262879	Carrot Top Industries			267.71
<b>553</b> 810	335	Maintenance And Repair Service - Buildings	2018-12-06	1010262902	Lowe's			82.50
<b>ร์โ</b> 810	335	Maintenance And Repair Service - Buildings	2018-12-13	1010262985	-			5,300.00
51810	335	Maintenance And Repair Service - Buildings	2018-12-20	1010263020				700.00
51810	335	Maintenance And Repair Service - Buildings	2018-12-20	1010263035				105.99
51810	335	Maintenance And Repair Service - Buildings	2018-12-20	1010263046				41.49
51810	338	Maintenance And Repair Services - Vehicles	2018-12-06	1010262911				38.00
51810	399	Other Contracted Services	2018-12-13	1010262949	-			383.92
51810	410	Custodial Supplies	2018-12-06	1010262926				2,646.38
51810	410	Custodial Supplies	2018-12-20	1010263015				237.39
51810	425	Gasoline	2018-12-13	1010262954				2,798.64
51810	434	Natural Gas	2018-12-20	1010262994	Atmos Energy			
51810		Other Facilities				Total:	18	15,197.09
E1040	054	Destels	2018-12-13	1010262938	Canon Solutions America, Inc			117.42
51910	351	Rentals	2018-12-27	1010263054				22.95
51910 <b>51910</b>	435	Office Supplies Preservation Of Records				Total:	2	140.37
								553.35
52100	435	Office Supplies	2018-12-27	1010263054		Total:	1	553.35
52100		Accounting And Budgeting	.,,					150.99
52200	302	128 Advertising	2018-12-13	1010262944	Citizen Tribune		Return to Regular Calendar	100.99

# COMMISSION APPROVAL LISTING MONTHL LIECKS



				Check Nbr	Description		/	Amount Paid
ACCT	OBJ					Total:		150.99
52200		Purchasing	·····	************************************			·	
		0	2018-12-06	1010262880	Century Link/Business Services			5.71
52300	307	Communication	2018-12-13		Fuelman			147.00
52300	425	Gasoline Office Supplies	2018-12-13		English Mountain Spring Water			20.00
52300	435	Office Supplies	2018-12-27		Evans Office Supply Co			165.78
52300	435	Office Supplies	2018-12-06		SHI International Corp.			103.00
52300	709	Data Processing Equipment Property Assessor's Office				Total:	5	441.49
52300		Property Assessor's Unice						100 59
50010	054	Daniela	2018-12-20	1010262997	Canon Solutions America, Inc			108.58
52310	351	Rentals Reappraisal Program				Total:	1	108.58
52310		Reappraisal Program	/**************************************	,,,,,,,,,,,,,,,,,,,,,,,,,,,,,,,,,,,,,,,				0.06
CO 400	207	Oinstian	2018-12-06	1010262880	Century Link/Business Services			0.06
52400	307	Communication	2018-12-13		Canon Solutions America, Inc			117.42
52400	351	Rentals	2018-12-20					1,477.14
52400 52400	355	Travel Office Supplies	2018-12-13					8.00
52400	435	Onice Supplies County Trustee's Office			•	Total:	4	1,602.62
52400		County Trustee's Office	***********************************					44.05
- 	207	Communication	2018-12-06	1010262880	Century Link/Business Services			11.25
ණු500 ණු500	307 207	Communication	2018-12-06	1010262929				97.98
<u>52500</u>	307	Communication Communication	2018-12-13				· · · · · · · · · · · · · · · · · · ·	38.18
52500 52500	307 351		2018-12-13	1010262938	Canon Solutions America, Inc			147.75
52500 52500	351	Rentals	2018-12-06	1010262881	-			65.99
58000 5800	355	Travel	2018-12-06	1010262899				4.12
52500 52500	355	Travel	2018-12-06	1010262910				39.95
52500 52500	355	Travel Office Supplies	2018-12-13	1010262949				33.00
52500 52500	435	Office Supplies	2018-12-27	1010263054				195.43
52500	435	Office Supplies				Total:	9	633.65
52500		County Clerk's Office		*********	A			
	7	- · · •	2018-12-06	1010262929	Verizon Wireless			23.7
52600	307	Communication	2018-12-00	1010262976				487.00
52600	312	Contracts With Private Agencies	2018-12-13	1010263030	-			279.9
52600	312	Contracts With Private Agencies	2018-12-20	1010263030				429.1
52600	317	Data Processing Services	2018-12-20	1010262940				19.0
52600	709	Data Processing Equipment				Total:	: 5	1,238.8
52600		Data Processing			,			
	~~7	<b>•</b>	2018-12-06	1010262880	O Century Link/Business Services	د		1.4
52900 52000	307	Communication	2018-12-00	1010262934	-			381.5
52900 52900	307	Communication	2018-12-16	1010262909				139.1
52900 52000	317	Data Processing Services	2018-12-20	1010263058				1,850.0
52900	330	Operating Lease Payments	2018-12-20	1010263007	-			23.
52900 52000			2018-12-20	1010262918	-			43.
52900		Rentals 129 Rentals	2018-12-13	1010262979			Return to Regular Calend	n <b>dar</b> 19.
52900	a	Dontale	Aug. 147 1 1	•				

### COMMISSION APPROVAL LISTING MONTHL LIECKS



Fund: 10	1 Gen	Fund #(101)						
ACCT	OBJ	NAME	DATE	Check Nbr	Description		Amou	unt Paid 45.53
52900	351	Rentals	2018-12-13	1010262990	Waste Industries/102 Tidiwaste			45.55 809.00
52900	415	Electricity	2018-12-06	1010262906	Morristown Utilities			14.50
52900	435	Office Supplies	2018-12-13	1010262949	English Mountain Spring Water			3,326.19
52900		Other Finance				Total:	10	5,320.13
02000								120.22
53100	194	Jury And Witness Expense	2018-12-06	1010262883	Davy Crockett Restaurant			11.42
53100	307	Communication	2018-12-06	1010262880	Century Link/Business Services			61.10
53100	307 -	Communication	2018-12-06	1010262929	Verizon Wireless		·····	38.18
53100	307	Communication	2018-12-13	1010262934	AT&T			13.56
53100	349	Printing, Stationery And Forms	2018-12-20	1010263034	Shred-It			457.95
53100	351	Rentals	2018-12-13	1010262938	Canon Solutions America, Inc			339.00
53100	351	Rentals	2018-12-13	1010262973	Pitney Bowes			578.00
53100	399	Other Contracted Services	2018-12-20	1010263003	Davis, Donald R			1,824.13
53100	435	Office Supplies	2018-12-27	1010263054	Evans Office Supply Co			74.80
53100	435	Office Supplies	2018-12-27	1010263056	R Chatfield Co, Inc	Tatali	10	3,518.36
53100		Circuit Court				Total:	10	3,310.00
								4.42
53300	307	Communication	2018-12-06		Century Link/Business Services			19.09
<b>\$\$</b> 300	307	Communication	2018-12-13	1010262934				84.70
\$3300	351	Rentals	2018-12-20		Canon Solutions America, Inc			34.00
33300	435	Office Supplies	2018-12-13	1010262949	English Mountain Spring Water	Tetels	A	142.21
53300		General Sessions Court				Total:	4	
<b>533300</b> 53330		<b>- - · · · ·</b> · · · · ·						204.40
53330	307	Communication	2018-12-06	1010262929				38.18
53330	307	Communication	2018-12-13	1010262934				17.69
53330	322	Evaluation And Testing	2018-12-20	1010263023				117.42
53330	351	Rentals	2018-12-13	1010262938		onale		600.00
53330	355	Travel	2018-12-06	1010262920		onais		78.00
53330	355	Travel	2018-12-20	1010263014				78.00
53330	355	Travel	2018-12-20	1010263021				78.00
53330	355	Travel	2018-12-20	1010263024				13.00
53330	435	Office Supplies	2018-12-13	1010262949	-	Total	<u> </u>	1,224.69
53330		Drug Court	*****			Total:	J	.,==
		-						7.62
53400	307	Communication	2018-12-06		Century Link/Business Services			19.09
53400	307	Communication	2018-12-13	1010262934				147.75
53400	351	Rentals	2018-12-13	1010262938				18.00
53400	435	Office Supplies	2018-12-13	1010262949	•			265.20
53400	435	Office Supplies	2018-12-27	1010263054				150.00
53400	524	In Service/Staff Development	2018-12-27	1010263053	•	Total	• 6	607.66
53400		Chancery Court				ioidi		
- 5		-					- A Demiles Colordat	2.99
53500	307	Communication	2018-12-06	1010262880	Century Link/Business Services		Return to Regular Calendar	
		150						

#### COMMISSION APPROVAL LISTING MONTHL HECKS

Page: 5 Date: 7/2019 Time: 3:12:09AM

ACCT	OBJ	NAME	DATE	Check Nbr	Description		ΑΑ	mount Paid
53500	307	Communication	2018-12-06	1010262929	Verizon Wireless			42.91
53500	351	Rentals	2018-12-13	1010262938	Canon Solutions America, Inc			117.42
53500	355	Travel	2018-12-06	1010262892				247.50
53500	355	Travel	2018-12-06	1010262896	,			247.50
53500	355	Travel	2018-12-06	1010262897	<b>J</b>			192.50
53500	355	Travel	2018-12-06	1010262923	<b>J</b> .			247.50
53500	399	Other Contracted Services	2018-12-13	1010262987				1,525.00
53500	422	Food Supplies	2018-12-13	1010262949	-1			15.00
53500	425	Gasoline	2018-12-13	1010262954				48.84
53500	425	Juvenile Court				Total:	10	2,687.16
<u></u>	- = 4							
53920	451	Uniforms	2018-12-06	1010262924	TruBlu Tactical Police Supply			218.93
53920	451	Uniforms	2018-12-20	1010263041				741.89
53920	524	In Service/Staff Development	2018-12-20	1010263019	5			338.00
53920	716	Law Enforcement Equipment	2018-12-20	1010263046	,,, _,, _			125.79
53920		Courtroom Security	•••••••••••••••••••			Total:	4	1,424.61
54110	307	Communication	2018-12-06	1010262880	Century Link/Business Services			55.41
star 110	307	Communication	2018-12-06	1010262929				2,312.00
5 110	307	Communication	2018-12-13	1010262934				95.45
5 110	307	Communication						1,865.65
5 <b>4</b> 110	307	Communication	2018-12-27	1010263060				
54,110 54,110	334	Maintenance Agreements	2018-12-20	1010262995				15,351.00
54110	338	Maintenance And Repair Services - Vehicles	2018-12-06	1010262884	• •			57.14
54110	338	Maintenance And Repair Services - Vehicles	2018-12-08	1010262966				1,655.34
54110	338	Maintenance And Repair Services - Vehicles	2018-12-13	1010262975		~		2,731.25
54110	338	Maintenance And Repair Services - Vehicles Maintenance And Repair Services - Vehicles	2018-12-13	1010262975	, , , , ,	د		120.00
54110 54110		•		1010262977	/ 3/			66.26
54110 54110	348	Postal Charges	2018-12-13		•			65.00
	351	Rentals	2018-12-06	1010262917				
54110	351	Rentals	2018-12-13	1010262938				173.21
54110	351	Rentals	2018-12-13	1010262973	,			339.00
54110	351	Rentals	2018-12-20	1010263040	··=·-·			65.00
54110	353	Towing Services	2018-12-06	1010262919	•			25.00
54110	355	Travel	2018-12-13	1010262953				152.50
54110	355	Travel	2018-12-13	1010262963				152.50
54110	355	Travel	2018-12-20	1010263031	-			82.50
54110	355	Travel	2018-12-20	1010263036	Standifer, Jimmy			82.50
54110	355	Travel	2018-12-20	1010263039	Swift, Megan N			192.50
54110	355	Travel	2018-12-20	1010263045				2,325.00
54110	355	Travel	2018-12-20	1010263048				464.00
54110	399	Other Contracted Services	2018-12-06	1010262922				35.70
54110	399	Other Contracted Services	2018-12-27	1010263055				29.00
54110	425 13	Gasoline	2018-12-06	1010262888				8,034,15
	13	31	<b></b>				Return to Regular Calendar	·

### COMMISSION APPROVAL LISTING MONTHL LIECKS

Page: 6 Date: 7/2019 Time: 9:12:09AM


Fund: 1/	.01 Gen	und #(101)		IHL MECKS		
ACCT	OBJ	NAME	DATE	Check Nbr		Amount Paid
54110	433	Lubricants	2018-12-13	1010262975	Royston Jeep Ram Chrysler Dodge	159.66 230.30
54110 54110	433 435	Office Supplies	2018-12-20	1010263046		209.91
		Office Supplies	2018-12-27	1010263054		17.50
54110 54110	435	Tires And Tubes	2018-12-06	1010262911		965.83
	450	Uniforms	2018-12-20	1010263041		965.83 59.98
54110 54110	451	Ontorms Other Supplies And Materials	2018-12-20	1010263005	East TN Diamond	59.98 59.98
54110 54110	499	Other Supplies And Materials	2018-12-20	1010263046	Suntrust Bankcard, NA	59.98 220.00
54110 54110	499 504	In Service/Staff Development	2018-12-06	1010262921		
54110	524	In Service/Staff Development	2018-12-20	1010263019		338.00
54110	524		2018-12-06	1010262913		20.34
54110	599	Other Charges	2018-12-06	1010262925		350.00
54110	599	Other Charges	2018-12-13	1010262949		15.00
54110	599	Other Charges	2018-12-13	1010262956		100.00
54110	599	Other Charges	2018-12-10	1010263006	-	60.00
54110	599	Other Charges	2018-12-20	1010263028		41.00
54110	599	Other Charges	2018-12-20	1010263049		25.00
54110	599	Other Charges	2018-12-20	1010262889		313.36
54110	716	Law Enforcement Equipment		1010263038		1,032.71
54110		Law Enforcement Equipment	2018-12-20	1010263036	-	226.22
5 <b>5</b> 110	716	Law Enforcement Equipment	2018-12-20		Total: 45	41,021.85
<u> </u>		Sheriff's Department				-
- <b>y</b> 2	-		2018-12-20	1010263045	9 Suntrust Bankcard, NA	153.23
54160	355	Travel				153.23
53/160	•••••	Administration Of The Sexual Offender Registry		******		
			0040 40 06	1010262887	7 Fenco Supply Co	23.84
54210		Maintenance And Repair Service - Buildings	2018-12-06	1010262894		525.00
54210		Maintenance And Repair Service - Buildings	2018-12-06	1010262894		328.57
54210		Maintenance And Repair Service - Buildings	2018-12-06			178.50
54210		Maintenance And Repair Service - Buildings	2018-12-06	1010262917	•	1.21
54210		Maintenance And Repair Service - Buildings	2018-12-06	1010262930		426.84
54210		Maintenance And Repair Service - Buildings	2018-12-13	1010262982		140.00
54210		Maintenance And Repair Service - Buildings	2018-12-13	1010262985	•	520.00
54210		Maintenance And Repair Service - Buildings	2018-12-13	1010262986		844.50
54210		Maintenance And Repair Service - Buildings	2018-12-20	1010262991		138.00
54210			2018-12-20	1010263002		206.31
54210			2018-12-06	1010262900	00 Large Equipment Inc	125.39
54210			2018-12-06	1010262882		4,837.76
54210			2018-12-06	1010262885		2,600.00
54210			2018-12-06	1010262898		1,674.18
54210			2018-12-06	1010262907		51,455.00
54210			2018-12-06	1010262915		2,686.40
			2018-12-06	1010262916		2,080.40
54210			2018-12-13	1010262962	52 Laboratory Corporation Of Amer	
54210	0 340	Medical And Dental Services	2018-12-13	1010262974		mlar Calendar
54210	) 340	Medical And Dental Services				

### COMMISSION APPROVAL LISTING MONTHE HECKS



Fund: 10	101 Gen Fund #(101)					· · · · · · · · · · · · · · · · · · ·		
ACCT	OBJ	NAME	DATE	Check Nbr	Description			Amount Paid 392.00
54210	340	Medical And Dental Services	2018-12-13		University Radiology			29.00
54210 54210	340 340	Medical And Dental Services	2018-12-20		American Esoteric Laboratories			735.00
		Medical And Dental Services	2018-12-20		Anderson Oral & Maxillofacial			10,675.20
54210	340	Medical And Dental Services	2018-12-20		Cocke Emergency Group, PC			2,069.60
54210	340	Medical And Dental Services	2018-12-20	1010263001	Cocke Physician Services, PC			2,009.00
54210	340	Medical And Dental Services	2018-12-20	1010263004	East Tennessee Spine and Orthopae	dic Spe	cialist	422.40
54210	340	Medical And Dental Services	2018-12-20		Laboratory Corporation Of Amer			1,407.00
54210	340	Medical And Dental Services	2018-12-20		Lakeway Regional Hospital			2,570.00
. 54210	340	Medical And Dental Services	2018-12-20		Mobile Images Acquisition LLC			50.00
54210	340	Medical And Dental Services	2018-12-20	1010263027	Morristown-Hamblen EMS			
54210	340	Medical And Dental Services	2018-12-20	1010263029	Morristown-Hamblen Hospital			5,154.22
54210	340		2018-12-20	1010263042	University Radiology			25.20
54210	340	Medical And Dental Services	2018-12-20	1010263044	Vista Radiology			87.30
54210	340	Medical And Dental Services	2018-12-13	1010262938	Canon Solutions America, Inc			147.75
54210	351	Rentals	2018-12-20	1010263040	T.E.G. Enterprises			170.00
54210	351	Rentals	2018-12-13	1010262943	Chem Clean Systems LLC			1,034.84
54210	410	Custodial Supplies	2018-12-13	1010262990	Waste Industries/102 Tidiwaste			574.89
54210	410	Custodial Supplies	2018-12-20	1010263015	Kelsan Inc			624.62
54210	410	Custodial Supplies	2018-12-20	1010263052	Chem Clean Systems LLC			699.89
<b>\$</b> 4210	410	Custodial Supplies	2018-12-13	1010262937	Borden Dairy Of Ky / Flavorich			1,612.70
<b>5</b> 4210	422	Food Supplies	2018-12-13	1010262951	Flowers Baking Company			2,575.45
54210	422	Food Supplies	2018-12-13	1010262952	Food City			5.00
54210	422	Food Supplies	2018-12-13	1010262972	Pfg Hale , Inc			40,532.38
<b>S</b> 4210	422	Food Supplies	2018-12-13	1010263054	Evans Office Supply Co			765.73
54210	435	Office Supplies	2018-12-27	1010262952	Food City			370.32
54210	599	Other Charges		1010263034	Shred-It			20.34
54210	599	Other Charges	2018-12-20	1010263037	Starr Equipment Company Inc			231.00
54210	710	Food Service Equipment	2018-12-20	1010262876	Blackfox, LLC			540.00
54210	716	Law Enforcement Equipment	2018-12-06			Total:	47	142,607.17
54210		Jail	******************************	******				
				40400000000	Century Link/Business Services			8.08
54250	307	Communication	2018-12-06	1010262880				106.63
54250	307	Communication	2018-12-06	1010262929				997.93
54250	338	Maintenance And Repair Services - Vehicles	2018-12-06	1010262903				129.19
54250	425	Gasoline	2018-12-13	1010262954				225.00
54250	463	Testing	2018-12-20	1010263045	Suntrust Bankcard, NA	Tatalı	5	1,466.83
54250		Work Release Program			*****	Total:	5	,,,,,,,,,,,,,,,,,,,,,,,,,,,,,,,,,,,,,,,
04200								56.00
54410	307	Communication	2018-12-06	1010262875				25.00
54410		Maintenance And Repair Services - Vehicles	2018-12-06	1010262911				341.58
54410		Gasoline	2018-12-13	1010262954				34.00
54410		Other Charges	2018-12-06	1010262929				83.99
54410		_	2018-12-13	1010262952	-			12.98
54410	599	Other Charges 133	2018-12-20	1010262996	Bell, Chris E		Return to Reg	jular Calendar
04410	555	133						

#### COMMISSION APPROVAL LISTING MONTHL LIECKS



ACCT	OBJ	NAME	DATE	Check Nbr	Description		An	nount Paid
54410	599	Other Charges	2018-12-27	1010263050	Access Unlimited			6.00
54410	599	Other Charges	2018-12-27	1010263057	REVS			19.00
54410		Civil Defense			•••••	Total:	8	578.55
54610	312	Contracts With Private Agencies	2018-12-13	1010262936	Axis Forensic Toxicology, Inc.			275.00
54610	312	Contracts With Private Agencies	2018-12-13	1010262955	Giles, Todd E			240.00
54610	312	Contracts With Private Agencies	2018-12-13	1010262961	Knox County Medical Examiner			1,800.00
54610	312	Contracts With Private Agencies	2018-12-13	1010262971	Peoples, Jimmy W			120.00
54610	312	Contracts With Private Agencies	2018-12-13	1010262980	Thompson, Claude, JR			560.00
54610	312	Contracts With Private Agencies	2018-12-13	1010262981	Thompson, Tom C, MD			2,083.3
54610	399	Other Contracted Services	2018-12-13	1010262947	Davis, Eddie			750.0
64610	435	Office Supplies	2018-12-27	1010263054	Evans Office Supply Co			295.99
54610		County Coroner/Medical Examiner				Total:	8	6,124.32
55110	307	Communication	2018-12-13	1010262934	AT&T			232.64
55110	309	Contracts With Government Agencies	2018-12-06	1010262880	Century Link/Business Services			51.2
5110	309	Contracts With Government Agencies	2018-12-06	1010262886	English Mountain Coffee			79.8
55110	309	Contracts With Government Agencies	2018-12-20	1010262994	Atmos Energy			142.9
ត្វ110	309	Contracts With Government Agencies	2018-12-20	1010262997	Canon Solutions America, Inc			17.4
<u>5110</u>	355	Travel	2018-12-06	1010262874	Becerra, Michele L			192.7
5110	355							125.4
5110	355	Travel	2018-12-06	1010262931	Wolfe, Sarah Jane			39.4
5110 5110	399	Other Contracted Services	2018-12-20	1010262998	Citizen Tribune			0.0
5110	399	Other Contracted Services	2018-12-20		Media Directions Advertising Inc.			1,251.4
55110		Local Health Center				Total:	10	2,133.1
55120	316	Contributions	2018-12-06		Morristown-Hamblen Humane Soc			12,500.0
55120		Rabies And Animal Control	•••••••••••••••••••••••••••••••••••••••			Total:	1	12,500.0
56700	307	Communication	2018-12-06	1010262909	MUS Fibernet			123.3
56700	307	Communication	2018-12-06	1010262929	Verizon Wireless			51.1
67 <b>0</b> 0	410	Custodial Supplies	2018-12-13	1010262990	Waste Industries/102 Tidiwaste			232.8
6700	415	Electricity	2018-12-13	1010262933	Appalachian Electric Co-Op			22.9
6700	415	Electricity	2018-12-13	1010262968	Morristown Utilities			5,080.0
6700	454	Water And Sewer	2018-12-13	1010262968	Morristown Utilities			3,028.0
67 <b>0</b> 0	499	Other Supplies And Materials	2018-12-06	1010262902	Lowe's			23.3
6700	599	Other Charges	2018-12-13	1010262949	English Mountain Spring Water			16.0
6700		Parks And Fair Boards				Total:	8	8,577.5
6900	309	Contracts With Government Agencies	2018-12-06	1010262895	Keep M'town Hamblen Beautiful			367.1
56900		Other Social, Cultural And Recreational			-	Total:	1	367.1
57100	307	Communication	2018-12-06	1010262880	Century Link/Business Services		Return to Regular Calendar	4.9

#### COMMISSION ADDIOVAL LISTING MONTHL LECKS



Amount Paid			Description	Check Nbr	DATE		OBJ	ACCT
47.47			Henry, Martha	1010262893	2018-12-06	Travel	355	57100
59.22			Long, Debra	1010262901	2018-12-06	Travel	355	57100
18.28			Fuelman	1010262954	2018-12-13	Travel	355	57100
88.36			Hobbs, Elizabeth	1010263013	2018-12-20	Travel	355	57100
218.25	5	Total:				Agricultural Extension Service		57100
660.00			DTWood Engineering Inc.	1010262948	2018-12-13	Engineering Services	321	57800
2,027.76			Keep M'town Hamblen Beautiful	1010262960	2018-12-13	Other Contracted Services	399	57800
2,687.76	2	Total:		 		Storm Water Management	•••••	57800
6.27			Century Link/Business Services	1010262880	2018-12-06	Communication	307	58300
6.27	1	Total:	,		******	Veterans' Services		58300
212.50			Hamblen County Government	1010263011	2018-12-20	Other Fringe Benefits	299	58600
28.00			Healthstar Physicians, Inc	1010262891	2018-12-06	Liability Insurance	506	58600
84.00			Healthstar Physicians, Inc	1010262957	2018-12-13	Liability Insurance	506	58600
324.50	3	Total:				Employee Benefits	•••••	58600
2,790.84			City of Morristown	1010262999	2018-12-20	Other Contracted Services	399	<b>5</b> 900
2,790.84	1	Total:				Miscellaneous_un		- <b>55</b> 900
				1010262890	2018-12-06	Land	715	91130 92130
4,900.00	1	Total:	·			Public Safety Projects		98130

Free a constraint contact to a first

Trange

COMMISSION ADDISOVAL LISTING



MONTHL AECKS



Fund: 11				Check Nbr	Description		Amount Paid
ACCT	OBJ			Check Nbr			37.50
55710	299	Other Fringe Benefits	2018-12-20	1160023537	Hamblen County Government		660.66
55710	302	Advertising	2018-12-13	1160023525			1,211.10
55710	336	Maintenance And Repair Services - Equipment	2018-12-06	1160023522			157.23
55710	336	Maintenance And Repair Services - Equipment	2018-12-13	1160023529			2,103.83
55710	336	Maintenance And Repair Services - Equipment	2018-12-13	1160023531	Premier Truck Group		241.08
55710	336	Maintenance And Repair Services - Equipment	2018-12-13	1160023532	Triad Freightliner		66,443.80
55710	359	Disposal Fees	2018-12-06	1160023520			10,169.52
55710	412	Diesel Fuel	2018-12-13	1160023526			209.91
55710	412	Gasoline	2018-12-13	1160023526			353.92
55710	425	Uniforms	2018-12-27	1160023538			41.97
55710	499	Other Supplies And Materials	2018-12-06	1160023518			115.00
55710	499 499	Other Supplies And Materials	2018-12-06	1160023519			130.80
		Other Supplies And Materials	2018-12-13	1160023528			48.00
55710	499	Other Supplies And Materials	2018-12-20	1160023533			540.00
55710	499	Other Supplies And Materials	2018-12-20	1160023534			289.95
55710	499	Other Supplies And Materials	2018-12-20	1160023535			119.99
55710	499	Other Supplies And Materials	2018-12-27	1160023538	B Cintas Corp., Loc. 207		
55710	499	Other Supplies And Materialo				17	82,874.26
55710		Sanitation Management					
ปลา					Selfandina Charsonia Merce Sentenian Fau	14(10)	目前目前874074720-3
	41174194						

Return to Regular Calendar

Fund: 131 High Public Works Fund (#131)

#### COMMISSION APPROVAL LISTING MONTHL DIECKS



Fund: 13	31 Higr.	Public Works Fund (#131)					·····	
ACCT	OBJ	NAME	DATE	Check Nbr	Description			Amount Paid
61000	302	Advertising	2018-12-13	1313042111	Citizen Tribune			154.40
61000	307	Communication	2018-12-18		Comcast Cable			66.00 156.08
61000	307	Communication	2018-12-06	1313042106	Verizon Wireless			156.08
61000	307	Communication	2018-12-13	1313042109	AT&T			78.46
61000	317	Data Processing Services	2018-12-27	1313042131	CDC Holdings			135.00
61000	415	Electricity	2018-12-20	1313042124	Holston Electric Cooperative			872.48
61000	435	Office Supplies	2018-12-27	1313042133	Evans Office Supply Co			99.39
61000	435	Propane Gas	2018-12-13	1313042114	Heritage Propane			1,394.75
61000	442	Water and Sewer	2018-12-20	1313042126	Morristown Utilities		1.100 - 11	70.00
61000	404 511	Vehicle And Equipment Insurance	2018-12-06	1313042103	Strate Insurance Group			27.00
61000	599	Other Charges	2018-12-06	1313042100	Lowe's			22.48
61000	599 599	Other Charges	2018-12-13	1313042107	Able Exterminators, Inc			85.00
61000	599 599	Other Charges	2018-12-13	1313042112	Elliott Boots			100.00
61000		Other Charges Other Charges	2018-12-20	1313042119	Country Corner Restaurant			540.00
61000	599 500	-	2018-12-20	1313042123	Healthstar Physicians, Inc			28.00
	599	Other Charges	2018-12-20	1313042128	Suntrust Bankcard, NA			85.10
61000	599	Other Charges	2018-12-27	1313042132				179.99
61000	599	Other Charges				Total:	17	4,094.13
61000	•••••	Administration		******	**********			
Jan			2018-12-13	1313042108	Above All Equipment Rental			984.00
<b>§</b> 2000	351	Rentals	2018-12-06	1313042100				1,384.74
62000	403	Asphalt - Cold Mix	2018-12-00	1313042110				1,239.78
\$2000	404	Asphalt - Hot Mix	2018-12-13	1313042130				4,444.44
62000	404	Asphalt - Hot Mix	2018-12-27	1313042129	•			9,733.02
62000	409	Crushed Stone	2018-12-20	1313042097				107.50
62000	426	General Construction Materials		1313042098	-			8,525.96
62000	444	Salt	2018-12-06	1313042098	•			443.18
62000	451	Uniforms	2018-12-20		•	Total:	8	26,862.62
62000		Highway And Bridge Maintenance	*****	,		IViai.	0	
1			0040 40 42	1313042113	Fuelman			1,256.93
63100	412	Diesel Fuel	2018-12-13					1,994.69
63100	412	Diesel Fuel	2018-12-20	1313042127				459.80
63100	416	Equipment Parts - Heavy	2018-12-06	1313042099				162.87
63100	416	Equipment Parts - Heavy	2018-12-06	1313042104	• • •			5,925.09
63100	416	Equipment Parts - Heavy	2018-12-13	1313042115				200.96
63100	416	Equipment Parts - Heavy	2018-12-20	1313042120	•			45.54
63100	416	Equipment Parts - Heavy	2018-12-20		Interstate Tractor			55.22
63100	424	Garage Supplies	2018-12-06	1313042096	-			460.29
63100	424	Garage Supplies	2018-12-06	1313042102	•			1,314.07
63100	425	Gasoline	2018-12-13	1313042113				4,116.16
63100	450	Tires And Tubes	2018-12-20	1313042121				192.00
63100	499	Other Supplies And Materials	2018-12-20	1313042118	B Cintas Corp., Loc. 207			
63100		Operation And Maintenance Of Equipment				Total:	12	16,183.62
		oporation					Poturn to Rea	nular Calendar

Return to Regular Calendar

COMMISSION A PRE	OVAL LISTING
MONTHL	HECKS



.

Fund: 131 Higt. Public Works Fund (#131)	MONT	HLAECKS	Time: 9:14:01AM
ACCT OBJ NAME	DATE	Check Nbr Description	Amount Paid
		Property and the second of the second of the	

## **Resolution 19-01 Wal- Mart Grant**

Motion by Randy Debord, seconded by Thomas Doty to authorize

Resolution 19-01 to apply for a 2018-2019 Wal-Mart Foundation Community Grant for the

Hamblen County Sheriff's Department.

J. Stepp	YES	VACCIER	âtes ett
T. Horner	YES	T. Ward	YES
C. Cutshaw	YES	W. NeSmith	YES
R. Debord	(M) YES	VChairT. Goins	YES
	Absent	T. Doty	(2) YES
J. Akard	YES	L. Jarvis	YES
Humisman	Absent	Chair H. Shipley	YES
S. Long	YES	NU	
9.b.	Passed (12 YES - (	0 NO - 0 ABS - 3 Absent)	Majority Vo



To: Hamblen County Commissioners

From: Bill Brittain, County Mayor

Date: January 9, 2019

Re: Wal-Mart Foundation Community Grant - Hamblen County Sheriff's Department

The Hamblen County Sheriff's department would like to apply for a \$1,000 Wal-Mart Foundation Community Grant. If awarded, the money will be used to purchase ID kits for children. This is a non-matching grant. I am asking for approval to apply for this grant.

#### Resolution 19-01

#### A RESOLUTION OF THE COUNTY COMMISSON OF HAMBLEN COUNTY, TENNESSEE AUTHORIZING THE 2018-2019 WAL-MART FOUNDATION COMMUNITY GRANT APPLICATION – HAMBLEN COUNTY SHERIFF'S DEPARTMENT

Resolution authorizing submission of an application for Wal-Mart Foundation Community Grant for FY 2018-2019 from the Wal-Mart Foundation and authorizing the acceptance of said grant.

Whereas, the Hamblen County Commission intends to apply for the aforementioned grant from the Wal-Mart Foundation, and

Whereas, the contract for the grant for FY 2018-2019 will impose certain legal obligations upon Hamblen County.

#### Now, therefore, be it resolved:


- 1. That Bill Brittain, County Mayor of Hamblen County, is hereby authorized to apply on behalf of Hamblen County for a Wal-Mart Foundation Community Grant for FY 2018-2019 from the Wal-Mart Foundation.
- 2. That should said application be approved by the Wal-Mart Foundation, then Bill Brittain of Hamblen County is authorized to execute contracts or other necessary documents, which may be required to signify acceptance of the Wal-Mart Foundation Community Grant by Hamblen County.

Approved at the regular meeting held on the  $24^{th}$  day of January, 2019.

County Mayor

Attest: County Clerk

Chairmán



### Budget Amendment- Fund #101 County Clerk

 Motion Randy Debord, seconded by Tim Horner to approve the budget amendment for Fund # 101 County Clerk in the amount of \$20,000.

J. Stepp	YES		
T. Horner	(2) YES	T. Ward	YES
C. Cutshaw	YES	W. NeSmith	YES
R. Debord	(M) YES	VChairT. Goins	YES
	Ameria	T. Doty	YES
J. Akard	YES	L. Jarvis	YES
		Chair H. Shipley	YES
S. Long	YES	τ.	
9.c.1.	Passed (12 YES - 0	NO - O ABS - 3 Absent)	Majority Vote



OFFICE OF THE MAYOR

### Hamblen County Commission

Month	December	Year 20	018			
Fund	<del>.</del>	#101 DEPT:	County Cle	rk	<i>.</i>	
Acc	ount Number	De INCREASE APPROPRIAT County Clerk's Office	iscription IONS:		Increase	Decrease
	52500.709	Data Processing Equipmen	at		\$20,000.00	
·····		DECREASE FUND BALAN			· · · · · · · · · · · · · · · · · · ·	:
	34510	Restricted for General Gov	ernment			\$20,000.00
	criptions of issue:					
То аррго	priate funds for th	he County Clerk's office's data	processing needs	s of updated compu	ters, printers,	etc.
	$\overline{\mathcal{A}}$				· · ·	
Signatur Title : Date:	e: fit Om 12-31-	Clark 18		For Finance Depart Reviewed by: Budget Amendment Date:		

## Budget Amendment -- Fund #101 Courtroom Security

Motion Randy DeBord, seconded by Thomas Doty to approve the budget amendment for Fund # 101 Courtroom Security in the amount

of \$96.40 Absent J. Stepp YES vacant T. Ward YES T. Horner YES W. NeSmith YES YES C. Cutshaw YES **VChairT. Goins** (M) YES **R. Debord** (2) YES T. Doty Absent 8. Haun YES L. Jarvis YES J. Akard **Chair H. Shipley** YES J. Huntsman Absent YES S. Long Passed (12 YES - 0 NO - 0 ABS - 3 Absent) Majority Vote > 9.c.2.



Month	December	Year	2018	-		i	
Fund		#101	DEPT:	Courtroon	a Security		
Acc	ount Number		and the second	iption		Increase	Increase
		INCREASE AP General Gover		NS:			+
		General Gover	antent	<u> </u>			÷ <u> </u>
	53920.187	Overtime Pay	······································			\$ 96.40	,
		DECREASE FU	ND BALANC	C:			
	44170	Miscellaneous	Refunds				\$ 96.40
				,,,			+
							+
						I	
Brief De	criptions of issu	<u>e:</u>				i	
To anom	mriate and recor	d funds received for	reimburgemen	t costs assoc	isted with inmate	transport to	
	Bend Mental H						
······································						· · · · · · · · · · · · · · · · · · ·	
				·	<u></u>	<u>-</u> .	
Signatur	e:	enition	avan		For Finance Dep. Reviewed by:	artment Only:	
Title :	Exise ,	al finde	Instance		Budget Amender	1	-
Date:	l l	2-31-18			Date:		

ſ

Budget Amendment – Fund #101 Other Facilities

Motion by Randy DeBord, seconded by Jim Stepp to approve the budget amendment for Fund #101 Other Facilities in the amount of \$612.

J. Stepp	(2) YES	Vacant	
T. Horner	YES	T. Ward	YES
C. Cutshaw	YES	W. NeSmith	YES
R. Debord	(M) YES	VChairT. Goins	YES
D. H. MIN		T. Doty	YES
J. Akard	YES	L. Jarvis	YES
	ar south	Chair H. Shipley	YES
S. Long	YES		
9.c.3.	Passed (12 YES -	0 NO - 0 ABS - 3 Absent)	Majority Vo



OFFICE OF THE MAYOR

2018

Hamblen	County	Commission
---------	--------	------------

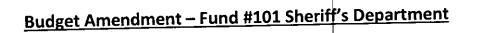
Month	December	Year
	and the second	

Account Number	Description	Increase Increase
	INCREASE APPROPRIATIONS:	
	General Government	
		\$ 612.00
51810.307	Communication	
800000 (B.I.I.		
and a second state of the	л антик 1979 г. такжа br>1	
	INCREASE REVENUES:	
		\$ 612.0
44170	Miscellaneous Refunds	

Brief Descriptions of issue:		
1	Contractory of the second s	Name of the second s
To appropriate and record funds received for reimbursement	nt of phone charges.	and the second
Versioner 1817 Water A. C. P. Communication Commu	an de papare en consentie de la consense 5 als 32.000 y este a consens 30.000 est est en consense de consense d	
		Manufacture (MCCOMPENSION and a conference of the Manufacture of the M
		yr yngerdenningergerne. Yr i'r feleningergerne ar yn referenninger ar yn referenninger ar yn referenninger ar y

Sell Buttan Signature: Title : Date:

For Finance Departm Reviewed by:	ent Only:
Budget Amendment:	
Date:	



Motion by Randy Debord, seconded by Jim Stepp to approve the budget

amendment for Fund # 101 Sheriff's Department in the amount of \$11.60

J. Stepp	(2) YES	vacant	
T. Horner	YES	T. Ward	YES
C. Cutshaw	YES	W. NeSmith	YES
R. Debord	(M) YES	VChairT. Goins	YES
		T. Doty	YES
J. Akard	YES	L. Jarvis	YES
I. Huntsman	Absent	Chair H. Shipley	YES
S. Long	YES		
9.c.4.	Passed (12 YES - C	NO - 0 ABS - 3 Absent)	Majority Vote



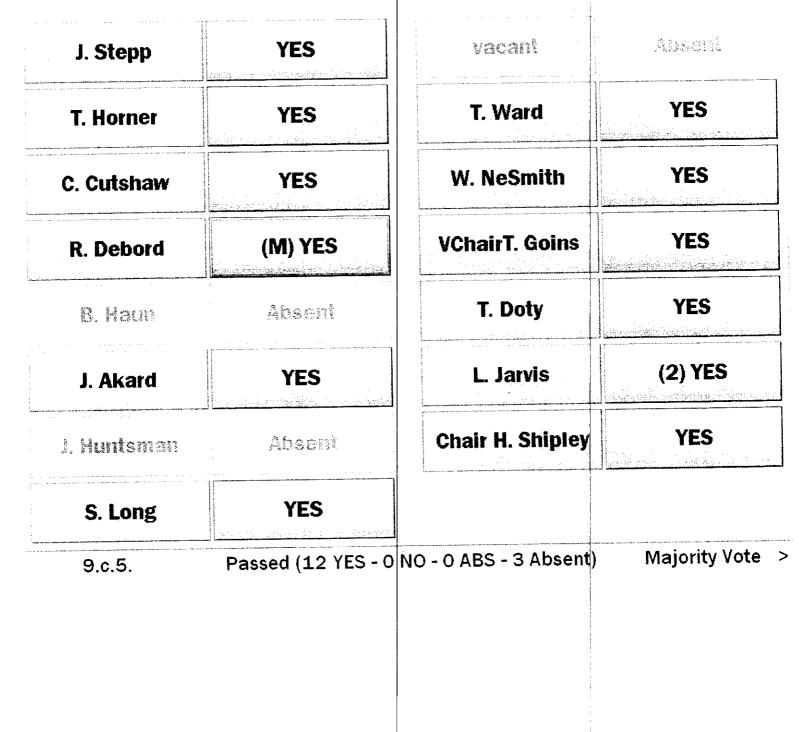
Fund	#101 DEPT:	Sheriff's Department	ļ	×
Account Number	Desc	ription	Increase	Increase
<u> </u>	INCREASE APPROPRIATIO	)NS:		
	General Government			
54110.599	Other Charges		\$ 11.60	
			·	
	DECREASE FUND BALANC	5:		
44170	Miscellaneous Refunds			\$ 11.6
			·····	
Brief Descriptions of iss	he:	,	 	<del></del>
	ord funds received for reimburseme	nt of credit balance with Sirius	XM Satellite Ra	idio
o appropriate and reco				
o appropriate and reco			······································	
o appropriate and reco				
o appropriate and reco				
o appropriate and reco				
Signature:		For Finance Den Reviewed by: Budget Amendm		

144

Budget Amendment – Fund #131 Highway Department

Motion by Randy Debord, seconded by Doe Jarvis to approve the budget

amendment for Fund # 131 Highway Department in the amount of \$4,903





2018

### Hamblen County Commission

December Month

Fund

Year

DEPT:

#131

**Highway Department** 

Account Number	Description	Increase	Decrea
Account Number	INCREASE APPROPRIATIONS:		<u> </u>
	INCREASE APPROPRIATIONS: Highway Department, Capital Outlay		<u> </u>
		\$4,903.00	<u> </u>
68000.718	Motor Vehicles		
			ļ
			<u> </u>
······································	DECREASE FUND BALANCE:		
·····			\$ 4,903
39000.000	Unassigned		

	and the second	
Brief Descriptions of issue:		
To increase appropriations to cover the purchase price of a	new dump truck in excess of budge	ted amount.
To increase appropriations to cover the purchase price of a There was \$165,000 originally budgeted for this purchase.	FINAL COST OF NEW DUMP FORK WAS	

Signature:

Title :

Hambley County Road Supt. 01-02-19

Date:

For Fins Reviewe	d by:	ent Only:
Budget	Amendment:	! <del> </del>
Date:		

# Approval of 2019 Hamblen County Road List

Motion by Tim Goins, seconded by Doe Jarvis to approve the

2019 Hamblen County Road List as presented.

J. Stepp	YES	Ver Contra	Anseni
T. Horner	YES	T. Ward	YES
C. Cutshaw	YES	W. NeSmith	NO
R. Debord	YES	VChairT. Goins	(M) YES
8. Haun		T. Doty	YES
J. Akard	YES	L. Jarvis	(2) YES
funtsman	Absent	Chair H. Shipley	YES
S. Long	YES		
10.a.	Passed (11 YES - 1	NO - O ABS - 3 Absent)	Majority



## HAMBLENCOUNTY 2018 ROAD LIST

AILSHIE RD.WITT ROADWATKINS CHAPEL ROAD0.53Act10ALEXANDER RD.CHUCKY RIVER RD.DEAD END0.52ASP18ALEXANDER RD.BRIGHTS PIKECUL-DE-SAC0.40ASP24ALISHA AVE.BRIGHTS PIKELAKESHORE RD.0.09ASP22ALLEN RD.WINDY COVE LN.LAKESHORE RD.0.27BST22ALPHA DR.COLLINSON FORD RD.DEAD END0.05ASP20	2 2 2 2 2
ROADBEGINNINGEntring0.31ASP24ACADEMY DR.COUNTRY ROADMOUNTAIN LAUREL0.31ASP24ACORN DR.SEVEN OAKS DR.SUSSEX LN.0.09ASP24ACORN DR.WITT ROADWATKINS CHAPEL ROAD0.35ASP202AILSHIE RD.WITT ROADDEAD END0.52ASP182ALEXANDER RD.CHUCKY RIVER RD.DEAD END0.40ASP24ALISHA AVE.BRIGHTS PIKECUL-DE-SAC0.40ASP24ALLEN RD.WINDY COVE LN.LAKESHORE RD.0.09ASP22ALLEN RD.COLLINSON FORD RD.DEAD END0.27BST22ALPHA DR.COLLINSON FORD RD.DEAD END0.05ASP20	2 2 2 2 2
ACADEMY DR.COUNTRY ROADMOUNTAIN LAUREL0.31ACI21ACORN DR.SEVEN OAKS DR.SUSSEX LN.0.09ASP24ACORN DR.WITT ROADWATKINS CHAPEL ROAD0.35ASP202AILSHIE RD.WITT ROADDEAD END0.52ASP182ALEXANDER RD.CHUCKY RIVER RD.DEAD END0.40ASP24ALISHA AVE.BRIGHTS PIKECUL-DE-SAC0.40ASP24ALLEN RD.WINDY COVE LN.LAKESHORE RD.0.09ASP22ALLEN RD.COLLINSON FORD RD.DEAD END0.27BST22ALPHA DR.COLLINSON FORD RD.DEAD END0.05ASP20	2   2
ACORN DR.SEVEN OAKS DR.SUSSEX LN.0.09ASP24AILSHIE RD.WITT ROADWATKINS CHAPEL ROAD0.35ASP202AILSHIE RD.CHUCKY RIVER RD.DEAD END0.52ASP182ALEXANDER RD.CHUCKY RIVER RD.DEAD END0.40ASP24ALISHA AVE.BRIGHTS PIKECUL-DE-SAC0.40ASP22ALLEN RD.WINDY COVE LN.LAKESHORE RD.0.09ASP22ALPHA DR.COLLINSON FORD RD.DEAD END0.05ASP20	2   2
AILSHIE RD.WITT ROADWATKINS CHAPEL ROAD0.35ASP20AILSHIE RD.CHUCKY RIVER RD.DEAD END0.52ASP182ALEXANDER RD.BRIGHTS PIKECUL-DE-SAC0.40ASP24ALISHA AVE.BRIGHTS PIKELAKESHORE RD.0.09ASP22ALLEN RD.WINDY COVE LN.LAKESHORE RD.0.27BST22ALPHA DR.COLLINSON FORD RD.DEAD END0.05ASP20	2   2
ALEXANDER RD.CHUCKY RIVER RD.DEAD END0.52ASP162ALEXANDER RD.BRIGHTS PIKECUL-DE-SAC0.40ASP24ALISHA AVE.BRIGHTS PIKELAKESHORE RD.0.09ASP22ALLEN RD.WINDY COVE LN.LAKESHORE RD.0.27BST22ALPHA DR.COLLINSON FORD RD.DEAD END0.05ASP20	1 2
ALISHA AVE.BRIGHTS PIKECUL-DE-SAC0.40ASP24ALISHA AVE.WINDY COVE LN.LAKESHORE RD.0.09ASP222ALLEN RD.WINDY COVE LN.DEAD END0.27BST222ALPHA DR.COLLINSON FORD RD.DEAD END0.05ASP20	
ALLEN RD.WINDY COVE LN.LAKESHORE RD.0.09ASP22ALLEN RD.OLINSON FORD RD.DEAD END0.27BST22ALPHA DR.COLLINSON FORD RD.DEAD END0.05ASP20	
ALLEN ND. 0.27 BSI 22 ALPHA DR. COLLINSON FORD RD. DEAD END 0.05 ASP 20	4
	•
DURINDE OVER DEARING ROAD 0.43 ASP 16	3
ANT DR. THEFE SPRINGS RD MULLINS ROAD 2.83 ASP 20	2
ANDREW ODD ANDREW JOHNSON HWY GLENN DRIVE 0.47 ASP 22	2
ANDREW ON DRAZELAND DRIVE DEAD END 0.12 ASP 22	2
ANNE CIT. KIDWELLS RIDGE ROAD 0.64 ASP 24	1
A COLLETO: CUI-DE-SAC 0.30 ASP 24	1
APPLETREE CIR. OR AND ATREET GRAY STREET 0.07 ASP 16	3
ARC DR. MILBORN STREET ANDREW JOHNSON HWY 0.23 ASP 20	2
ARCHER CIR. BROOKS DRIVE OT HAVE 150 0.61 ASP 16	3
ARDEN LN. DEAD END TOTALIAN/K HILL 0.34 ASP 16	2
ARROW DR. INDIAN TRAIL DEAD SAD SAD 0.05 ASP 12	3
ARTHUR DR. CANTER DRIVE DELAD OLI ASP 12	3
ARVIN RD. CEDAR CREEK ROAD - PROCISION RD. 0.32 ASP 24	1
ASHFORD DR. DANBURY DRIVE DRUGEND DRVE DRVE DRVE DRVE DRVE DRVE DRVE DRV	1
ASHLEY CT. SCARLET DRIVE COLDE-SAC 0.07 ASP 22	2
AUDREY LN. SHIRLEY LANE DEAD END 0.13 ASP 24	1
ALITUMNUN STUFFEL ROAD DEAD END 0.00 000 24	1
AVERY LN. MAYES ROAD DEAD END 0.14 ASP 24	1
AZALEA CT. WISTERIA DRIVE DEAD END 0.14 / CO.	1
BALCHIST CHAPMAN STREET SOUTH COMBERLAND 0.22 ASD 24	1
BARBARA DR. BRITTON DRIVE DEAD END 014 ASP 24	1
BARDING DR FISH HATCHERY ROAD DEAD END 0.45 ADD 14	3
DARNARD DR OLD RUSSELLVILLE PIKE HIGHWAY 11-E 0.04 601	1
BAYBERRY DR WINDFIELD DR. CUL-DE-SAC 0.04 ASP 23	2
REACONLIGHT RD WARRENSBURG ROAD SILVER CITY ROAD 2.09 ASP 22	2
BEACON RD GREENBRIAR ROAD JEFFERSON COUNTY LINE 0.92 ASP 20	1
DEAD END ACADEMY DRIVE DEAD END 0.10 0.10 10	3
DEAD END OLD KENTUCKY ROAD DEAD END 0.06 ASP 12	3
PENVED DO LAMPKIN ROAD FALCON ROAD 0.26 ASP 17	3 2
DEADEND 0.14 ASP 19	
BIVERVIEW DRIVE 0.05 ASP 0	2
BEECHURST AVE. BUXTON ROAD	

January 24, 2019

## HAMBLEIN COUNTY 2018 ROAD LIST

		2018 ROAD LIST		an an anna an	n werten an the complete states with the	C-DIMERSION CONTRACTOR
	BEGINNING	ENDING	MI STATE	TYPE	WIDTH	CLASS
ROAD	RAVENWOOD DRIVE	COTTON WOOD LANE	0.28	ASP	24	1
BEECHWOOD CIR.	ANDREW JOHNSON HWY	DEAD END	0.25	ASP	20	2
BELLWOOD RD. N.	ANDREW JOHNSON HWY	MAPLE VALLEY ROAD	1.25	ASP	20	2
BELLWOOD RD. S.	BRENTWOOD DRIVE	BRENTWOOD DRIVE	0.27	ASP	24	4
BENJAMIN BLVD.	SILVER CITY ROAD	COUNTY LINE	2.27	BST	14	3
BENT CREEK RD.	-	CUL-DE-SAC	0.07	ASP	24	1
BENT VIEW LN.	STONEHENGE ANDREW JOHNSON HWY	WALL ST.	0.06	ASP	24	1
BENTON RD.			0.50	ASP	18	2
BERNIE CIR.		DEAD END	0.04	ASP	22	2
BERTIE CIR.	OLD FORD RD.	DEAD END	0.40	ASP	24	1
BETH DR.		FISH HATCHERY ROAD	1.00	ASP	20	2
BETHEL RD.	ST HWY 160	OLD KENTUCKY ROAD	0.82	ASP	17	3
BETHESDA RD.	ANDREW JOHNSON HWY	FORD ROAD	0.11	ASP	22	2
BETSY LN.		SEVEN OAKS DRIVE	0.15	ASP	24	1
BIG ELM DR.		CUL-DE-SAC	0.65	BST	24	1
BIG ORANGE DR.		CUL-DE-SAC	0.17	ASP	18	2
BIG WOODS DR.	HERRON DR.		0.09	ASP	18	2
BILL CIR.	TINA CIRCLE	CUL-DE-SAC	0.13	ASP	22	2
BIRCHWOOD CIR.	GREEN HILL DRIVE	CUL-DE-SAC	0.10	ASP	26	1
BLACKBERRY LN.	BRANDY DRIVE	DEAD END	0.38	ASP	22	2
BLUE RIDGE DR.	CLEAR VIEW ROAD		0.59	ASP	24	1
BLUEBIRD CIR.	INMAN BEND	OLD KENTUCKY	0.82	ASP	24	1
BOARDWALK CIR.	OLD KENTUCKY	DEAD END	0.46	ASP	20	2
BOAT DOCK RD.	CEDAR HILL ROAD	CUL-DE-SAC	0.28	ASP	18	2
BOAT LAUNCH RD.	BRIGHTS PIKE	MACEDONIA	3.38	ASP	20	2
BOATMANS MTN. RD.	NOES CHAPEL		0.74	ASP	16	3
BOATMANS RIDGE RD.	BOATMAN MTN. RD.	DEAD END	0.11	ASP	12	4
BOB WHITE TRAIL	FALL CREEK DOCK		0.03	ASP	24	1
BOBBIE CT.	DAN DRIVE		0.19	ASP	12	4
BOHANAN RD.	TALEY ROAD		0.05	ASP	22	2
BOND CIR.	JULIAN AVENUE	CUL-DE-SAC	0.30	ASP	26	1
BONNEVILLE DR.	LECONTE STREET	CUL-DE-SAC	0.30	ASP	20	2
BONNIE LN.	ENKA HWY	CUL-DE-SAC	0.04	ASP	20	2
BOUNDS DR.	ALPHA VALLEY HOME ROAD			ASP	20	2
BOW TRAIL	LAKESHORE RD.	CUL-DE-SAC	0.18	ASP	24	- 1
BRAD DR.	LAKE DRIVE	CUL-DE-SAC	0.06	ASP	18	2
BRADY DR.	ANDREW JOHNSON	FOX DRIVE	0.36	ASP	24	1
BRANDI DR.	ALISHA AVENUE	CUL-DE-SAC	0.17		24 16	3
BREEDING PIKE RD.	MAPLE VALLEY	DEAD END	0.45	BST	10	•

\_ . . . . . . . . . . . .

HAMBLENCOUNTY
2018 ROAD LIST

		2018 ROAD LIST				
			SELENGIH Star	SURFACE	SURFACE	CLASS
ROAD	BEGINNING		0.63	ASP	24	1
BRENTWOOD DR.	COTTONWOOD DRIVE	E. BRENTWOOD DRIVE	0.63	ASP	24	1
BRENTWOOD DR. E.	BRENTWOOD DRIVE	MURRELL ROAD		ASP	24	1
BRIAR CT.	CLAUDETTE DRIVE	WOODWARD DRIVE	0.13	ASP	22	2
BRIAR UT. BRIARWOOD DR.	GREENBRIAR ROAD	CUL-DE-SAC	0.30	ASP	26	1
BRIGHTON LN.	CARROLL ROAD	DEAD END	0.11	ASP	24	1
BRIGHT'S PIKE RD.	CHEROKEE PARK	FALL CREEK DOCK	5.63	ASP	16	3
BRIMER RD.	VINEYARD ROAD	DEAD END	0.37 0.65	ASP		
BRITT LN.	SHIELDS FERRY	DEAD END	0.85	ASP	20	2
BRITTON DR.	ANDREW JOHNSON HWY.	HUNTER ROAD	0.74	BST	24	1
BROCK LN.	VALLEY HOME ROAD	DEAD END		ASP	26	1
BROCKLAND DR.	DOVER ROAD	STAPLETON ROAD	1.14	ASP	26	1
BROCKLAND DR. BROCKWOOD DR.	DOVER ROAD	BROCKLAND DRIVE	0.40 0.19	ASP	18	2
	ALPHA VALLEY HOME	DEAD END	=	ASP	24	1
BROGAN RD. BROOKDELL DR.	MULLINS	CUL-DE-SAC	0.21	ASP	20	2
BROOKDELL DR.	ANDREW JOHNSON HWY	DEAD END	0.14	ASP	24	1
BROOKSIDE DR.	SULPHUR SPRINGS	CUL-DE-SAC	0.22	ASP	24	1
	MILLSTONE DRIVE	CUL-DE-SAC	0.04	ASP	24	1
BROOKVIEW DR.	WELLINGTON BLVD.	CUL-DE-SAC	0.07	ASP	24	1
BROUGHTON CT.	REMMINGTON DRIVE	PHILLIP LANE	0.31	BST	20	2
		CALVIN ROAD	0.24	ASP		2
BROYLES LN.	STANDIFER LANE	KIDWELLS RIDGE	0.06	ASP	24	1
BRUCE ST.	MARY STREET	LEOLA STREET	0.12	BST	20	2
BUCKINGHAM DR.	ST. PAUL ROAD	SPENCER HALE	1.47	ASP	18	2
BUELL CHAPEL RD.	BERNIE CIRCLE	DEARING ROAD	1.09	ASP	14	3
BUELL ST.	BOATMANS RIDGE	DEAD END	0.13	ASP	24	1
BUGGY RD.	PANTHER CREEK	PINEWOOD CIRCLE	0.21		18	2
BULLARD DR.	BRITTON DRIVE	DEAD END	0.11	ASP	15	3
BURKE LN.	OLD KENTUCKY	DEAD END	0.25	ASP	22	2
BURL LANE	ENGLISH STREET	DEAD END	0.06	ASP	22	1
BUTLER ST.	HUMMINGBIRD LN.	CUL-DE-SAC	0.20	ASP	18	2
BUTTERFLY CT.	LANGDON ROAD	DEAD END	0.04	ASP	16	3
BUXTON DR.	CEDAR CREEK ROAD	WINCHESTER AVENUE	2.01	ASP	24	1
BYRD RD.	MELANIE CIRCLE	CUL-DE-SAC	0.13	ASP	24 20	2
BYRON DR.	THREE SPRINGS	THREE SPRINGS	1.57	ASP	20	2
CAIN MILL RD.	HELTON-GABY ROAD	BROYLES LANE	0.19	ASP	20 24	1
CALVIN RD.	THOMPSIE DRIVE	HARVEY DRIVE	0.33	ASP	∠4 15	3
CAMBRIDGE CIR.	WARRENSBURG RD.	DEAD END	0.43	ASP	15 25	1
CAMDEN LN.	PANTHER CREEK	KIDWELLS RIDGE	2.18	ASP	20	1
CAMERON RD.	PANTIEN ONCEN					

# HAMBLEIN COUNTY 2018 ROAD LIST

		2018 ROAD LIST			www.courself.com/action/file/file	n hinne state and a state of the state of th
			LENGTHAN	and the second second second second	SURFACE	CLASS
	BEGINNING	ENFINE STREET	MI	TYPE	GRX: NYTON CONTROL OF CONTRO	1
ROAD	MEADOW RUN DRIVE	MEADOW RUN DRIVE	0.25	ASP	24 20	2
CANARY LN.	ANDREW JOHNSON	COUNTY LINE	0.64	BST		3
CANEY FORK RD.	WALL STREET	ANDREW JOHNSON	0.41	ASP	15	1
CANNERY RD.	SCENIC LAKE CIRCLE	CUL-DE-SAC	0.04	ASP	25	2
CANNON CIR.		ARTHUR DRIVE	0.27	ASP	20	1
CANTER DR.	HELTON LANE MAPLE LEAF DRIVE	SEVEN OAKS DRIVE	0.25	ASP	24	2
CANTERBURY DR.		ST. RT. 160	0.94	ASP	20 10	2
CANTER-KING RD.		CARLANNA DRIVE	0.08	BST	• •	2
CARL DR.	STEADMAN ROAD	DEAD END	0.23	BST	18	2
CARLANNA DR.	ANDREW JOHNSON	CUL-DE-SAC	0.25	ASP	24	2
CARLYLE AVE.	CEDAR CREEK ROAD	BIG WOODS DRIVE	0.15	ASP	20	2
CARMEL DR.	SEALS LANE	CUL-DE-SAC	0.22	ASP	24	2
CARNATION DR.	WISTERIA DRIVE	ANDREW JOHNSON	2.37	ASP	19	2
CARROLL RD.	DOVER	OLD KENTUCKY ROAD	0.13	ASP	20	
CASIO ST.	ROSA CIRCLE	DEAD END	0.33	ASP	21	2
CASTAIN DR.	SOUTH CUMBERLAND	CUL-DE-SAC	0.15	ASP	24	1
CATAWBA LN.	SEVEN OAKS DRIVE	DEAD END	0.40	ASP	15	3
CATRON LN.	W. ECONOMY	ANDREW JOHNSON	0.08	BST	18	2
CAUGHORN DR.	NICHOLSON ROAD	CUL-DE-SAC	0.23	ASP	24	1
CEDAR COVE DR.	COPPER RIDGE ROAD	DEAN END	0.80	ASP	14	3
CEDAR CREEK CHURCH RD.	BRIGHT'S PIKE	CUL-DE-SAC	2.34	ASP	23	2
CEDAR CREEK RD.	ANDREW JOHNSON	COUNTY LINE	0.15	ASP	24	1
CEDAR GROVE RD.	SIMPSON ROAD	LAKESHORE RD.	1.89	ASP	24	1
CEDAR HILL RD.	PANTHER CREEK	CUL-DE-SAC	0.09	ASP	24	1
CEDAR TRACE LN.	PINE BARREN DRIVE	CUL-DE-SAC	0.08	ASP	24	1
CEDARWOOD LN.	RAVENWOOD DRIVE	CUL-DE-SAC	0.20	ASP	26	1
CELESTE AVE.	RIDGEMONT DRIVE	JOE STEPHENS ROAD	1.37	ASP	22	2
CENTRAL CHURCH RD.	ANDREW JOHNSON	RODDY DRIVE	0.04	ASP	24	1
CHAN LN.	GRAY ST.		0.19	ASP	22	2
CHAPMAN ST.	BALCH STREET		0.19	ASP	24	1
CHARLENE DR.	BETH DRIVE	CUL-DE-SAC	0.07	ASP	24	1
CHARLESTON CT.	WESTOVER PLACE		0.14	ASP	22	2
CHARLIE'S DR.	NICHOLSON ROAD	ANDREW JOHNSON	3.28	ASP	23	2
CHEROKEE DR.	MCBRIDE ROAD	COLE ROAD	0.19	ASP	24	1
CHERRY BLOSSOM LN.	CHERRY BROOK LANE	CUL-DE-SAC	0.19	ASP	24	1
CHERRY BLOSSOM LN.	PRATT ROAD		0.19	ASP	24	1
CHERRYBROOK LIN. CHESTNUT OAK DR.	SEVEN OAKS DRIVE	SEVEN OAKS DRIVE	0.49	ASP	24	1
-	ACADEMY DRIVE	DEAD END	0.03	ASP	18	2
	DEANNA COURT	DEAD END	0.03	,		
CHRIS CIR.						

.....

## HAMBLEN COUNTY 2018 ROAD LIST

· · · · · · · · · · · · · · · · · · ·			LENGTH	SURFACE	SURFACE	
	BEGINNING	<b>BEITANDING BEITANDING BEITAN</b>	M	TYPE	WIDTH	CLASS
ROAD		DEAD END	0.22	ASP	14	3
CHRISTIAN VALLEY RD.	KAY DRIVE	CUL-DE-SAC	0.18	ASP	24	1
CHRISTINE LN.	ST. RT. 160	FISH HATCHERY ROAD	4.00	ASP	22	2
CHUCKY RIVER RD.	OLD WITT ROAD	OLD WITT ROAD	0.29	BST	18	2
CIRCLE DR.		COVE ROAD	0.08	ASP	16	3
CIRCLE DR. N.	WINDY COVE LANE	WINDY COVE LANE	0.70	ASP	24	1
CIRCLE POINT DR.	RAMBLING ROAD		0.07	ASP	24	1
CITRUS LN.	SUPLUR SPRINGS ROAD	DEAD END	0.55	ASP	20	2
CLAUDE COLLINS RD.	GREENBRIAR ROAD	BRIARWOOD	0.32	ASP	23	2
CLAUDETTE DR.		MCBRIDE	0.87	ASP	22	2
CLEARVIEW RD.	ROE JUNCTION ROAD	DEAD END	0.15	ASP	20	2
CLINT CIR.			0.14	ASP	20	2
CLOVER LN.	SPRINGVALE ROAD	HALE ROAD	2.56	ASP	22	2
CLYDE THOMAS RD.		DEAD END	0.09	ASP	24	1
COBBLE LN.	ST. PAUL CEDAR HILL ROAD	ALLEN ROAD	0.13	ASP	14	3
CODY RD.	SULPHUR SPRINGS	DEAE END	0.68	ASP	12	3
COFFEY RD.	SULPHUR SPRINGS	DEAD END	0.09	ASP	12	3
COFFEY RD. N.		WESTGATE CIRCLE	0.12	ASP	22	2
COLGATE DR.	BRITTON DRIVE	GOLDEN DR.	0.74	ASP	22	2
COLLINSON FORD RD.	HIAWATHA BOATMANS MTN, ROAD		0,61	ASP	18	2
CONRAD DR.		DEAD END	0.13	BST	14	3
COOPER DR.	ST RT 160	JAYBIRD ROAD	0.17	ASP	22	2
COPELAND DR.		REEDS CHAPEL	2.73	ASP	22	2
COPPER RIDGE RD.			0.66	ASP	20	2
CORBIN DR.	REEDS CHAPEL	SILVER FOX	0.34	ASP	24	1
COTTON TAIL LN.	SILVER FOX	RAVENWOOD DRIVE	0.35	ASP	24	1
COTTON WOOD LN.	PANTHER CREEK	RODDY DRIVE	0.38	ASP	22	2
COUNTRY RD.	FOX DRIVE	COUNTY LINE	0.68	ASP	16	3
COUNTY LINE RD.	STAGECOACH ROAD	MOUNTAIN VALLEY	1.53	ASP	18	2
COURTNEY RD.		CUL-DE-SAC	0.31	ASP	24	1
COVE EDGE TRAIL	TURNER'S LANDING RD.	KIDWELLS CHURCH ROAD	0.30	ASP	16	3
COVINGTON DR.	KIDWELLS CHURCH ROAD	KIDWELL RIDGE	0.41	BST	14	3
COWAN LN.	CAMERON ROAD	DEAD END	0.18	BST	26	1
CREECHWOOD DR.		CUL-DE-SAC	0.09	ASP	24	1
CREEK VIEW LN.		CUL-DE-SAC	0.06	ASP	24	1
CREEKSIDE CIR.		SHAVER DRIVE	0.15	ASP	24	1
CREST AVE. S.		DEAD END	0.06	ASP	24	1
CREST VIEW CIR.	CRESTWAY DRIVE	WINDCREST DRIVE	0.29	ASP	24	1
CREST WAY DR.	CAMERON ROAD		-			

## HAMBLEN COUNTY 2018 ROAD LIST

				A CONTRACTOR OF A CONTRACTOR O		
			LENGTH	SURFACE	and the second	CLASS
ROAD	BEGINNING	ENDING.	ML	BST	16	3
CRIGGER RD.	WHITE OAK GROVE	DEAD END	0.32	ASP	24	- 1
CROSS CREEK DR.	GREENBRIAR DRIVE	GREENBRIAR DRIVE	0.55	ASP	22	2
CROSS DR.	HELTON-GABY	SPOUT SPRINGS ROAD	0.26	ASP	24	1
CROSSWINDS DR.	FOWLER DR.	CUL-DE-SAC	0.22	ASP	14	2
CROXDALE RD. E.	CROXDALE RD. W.	DEAD END	0.20	ASP	13	4
CROXDALE RD. W.	SOUTH CUMBERLAND	ST. RT. 160	0.81	ASP	16	4
CUSTER DR.	BETHESDA ROAD	DEAD END	0.11	ASP	14	3
D. SHORT DR.	SHIELDS FERRY	CROSS DRIVE	0.19	ASP	15	3
DALTON FORD RD.	HWY 25-E	REEDS CHAPEL	0.66	ASP	22	2
DAMASCUS CIR.	POPLAR SPRINGS	POPLAR SPRINGS	0.27	ASP	24	1
DAN DR.	COPPER RIDGE	CUL-DE-SAC	0.65	ASP	26	1
DANBURY DR.	DOVER ROAD	BROCKWOOD DRIVE	0.54	ASP ASP	20	1
DANDELION CIR.	WENDY CIRCLE	CUL-DE-SAC	0.21	–	11	4
DARNELL RD.	MCBRIDE ROAD	DEAD END	0.16	ASP	10	4
DAVID ST. JOHN RD.	WILSON-HALVE ROAD	DEAD END	0.10	ASP	18	2
DEANNA CT.	REEDS CHAPEL	CHRIS CIRCLE	0.12	ASP	20	2
	STATE ROUTE 160	COUNTY LINE	1.37	ASP	26	- 1
DEARING RD.	GRAND DRIVE	CUL-DE-SAC	0.26	ASP	20	1
DEENA CIR. DEER RIDGE DR.	QUAIL HOLLOW	CUL-DE-SAC	0.20	ASP	16	
DEERFIELD DR.	McCLANAHAN ROAD	CUL-DE-SAC	0.14	ASP	20	2
	VINEYARD ROAD	WITT ACRES CIRCLE	0.29	ASP		3
DEHART DR.	FERNWOOD CHURCH	DEAD END	0.30	BST	14	J 1
DELEONARDO DR.	STACY AVENUE	NORTHBROOK DRIVE	0.28	ASP	24	2
DENEEN LN.	HWY 11-E	DEAD END	0.15	ASP	22	2
DENNISON DR.	CEDAR CREEK	CUL-DE-SAC	0.16	ASP	24	1
DENTON DR.	GRAND DRIVE	CUL-DE-SAC	0.08	ASP	24	2
DEPEW CIR.	HWY 11-E	OLD RUSSELLVILLE PIKE	0.07	ASP	22	2
DEPOT ST.	FOXGLOVE LANE	MEADOWLAND DRIVE	0.14	ASP	24	3
DEWBERRY DR.		THREE SPRINGS	0.45	ASP	14	
DODSON FERRY RD.	RONALD DRIVE	COUNTY LINE	0.52	ASP	20	2
DOGWOOD LN.		CUL-DE-SAC	0.21	ASP	24	-
DOVE ST.		FISH HATCHERY ROAD	3.11	ASP	22	2
DOVER RD.	SPENCER HALE	CUL-DE-SAC	0.21	ASP	12	4
DREW DR.	SOUTH CUMBERLAND	ROBLEE ROAD	0.01	ASP	22	2
DUGGAN RD.		CUL-DE-SAC	0.05	ASP	22	2
DUNN ST.		DEAD END	0.06	ASP	16	3
DURHAM DR.	SPENCER HALE		0.08	ASP	22	2
DYLAN LN.		LINDA	0.40	ASP	20	2
EAGLE TRL.	FISH HATCHERY					

A STATE AND A STATE AN		A STATE OF THE AREA STATE TO A STATE OF THE AREA STATE	LENGTH	SURFACE	SURFACE	
	BEGINNING	ENDING	MI	TYPE	WIDTH	CLASS
ROAD	Contraction of a second s	CUL-DE-SAC	0.35	ASP	24	1
EAGLE'S NEST DR.	GEORGE BYRD	CUL-DE-SAC	0.10	ASP	24	1
EAGLE'S VIEW CT.	EAGLE'S NEST	DEAD END	0.42	BST	22	2
EARLY BIRD HILL		DEAD END	0.34	BST	10	4
EARLY RD.		CUL-DE-SAC	0.04	ASP	24	1
EAST BRANCH DR.	SOUTH POINTE DRIVE	STAPLETON RD.	0.03	ASP	24	1
EAST HAMPTON BLVD.	JONES FRANKLIN	HEATH WINDS CT.	0.08	ASP	24	1
EAST WINDS LANE	BEACON LIGHT ROAD	DEAD END	0.20	ASP	16	1
ECONOMY RD. S.	MORRIS BLVD.	DEADEND	0.06	ASP	24	1
EDDIE PRICE BLVD.	STATE ROUTE 160	DEAD END	0.25	ASP	12	4
ELGERLOTTE LN.	NORTH CUMBERLAND	ROSA CIRCLE	0.69	ASP	18	2
ELGIN DR.	REED'S CHAPEL	SILVER CITY	1.32	ASP	20	2
ELIJAH MARTIN RD.	BEACON LIGHT	DEAD END	0.06	ASP	20	2
ELK DR.	ARC DR.	AMANDA AVENUE	0.11	ASP	20	2
ELLAREE DR.	RIVER VIEW DRIVE	CUL-DE-SAC	0.06	ASP	16	3
ELLENCLIFF CIR.	BRIARWOOD DRIVE	DEAD END	0.52	ASP	20	2
ELLER RD.	MAPLE VALLEY	DEAD END	0.02	ASP	20	2
ELLIS ST.	JULIAN AVENUE	CUL-DE-SAC	0.42	ASP	24	1
ELM WAY CIR.	HILL DRIVE		0.05	ASP	18	2
ELWOOD DR.	JAYBIRD ROAD		0.47	ASP	26	1
EMERALD AVE.	APOSTLE LANE		0.07	ASP	22	2
ENGLISH ST.	BUTLER STREET		0.27	ASP	24	1
ERIC DR.	LITTLE MOUNTAIN ROAD	CUL-DE-SAC	0.25	ASP	24	1
ESSEX LN.	SEVEN OAKS DRIVE	CHESTNUT OAK DRIVE	0.25	BST	14	3
EVERETT RD.	SUGAR HOLLOW S.	DEAD END	0.27	ASP	22	2
EVOLENE CIR.	LOWE DRIVE	DEAD END	0.21	BST	16	3
EWING RD.	FISH HATCHERY ROAD	DEAD END	0.06	ASP	24	1
FAIRFAX CIR.	LAWSON ROAD	CUL-DE-SAC	0.06	ASP	21	2
FALCON RD.	ELGIN DRIVE			ASP	23	2
FALL CREEK DOCK RD.	BRIGHT'S PIKE	DEAD END	0.75	ASP	23	2
FALL CREEK RD.	BRIGHT'S PIKE	THREE SPRINGS	1.12	ASP	24	_
FARM RD.	ST. RT. #160	DEAD END	0.23	ASP	14	3
FARM RD. FAWN LN.	COPPER RIDGE	BRIGHT'S PIKE	0.24		21	2
	BETSY LANE	CUL-DE-SAC	0.22	ASP	21	2
FERN CIR. FERNWOOD CHURCH RD.	SULPHUR SPRINGS	McCLANAHAN	1.66	ASP	16	3
FERNWOOD RD.	FERNWOOD CHURCH ROAD	DEAD END	0.14	BST	24	1
	SAVANNAH DRIVE	LEEANN DRIVE	0.13	ASP	24 15	3
FIELD STONE DR. FIRST ST. N.	THREE SPRINGS	2ND STREET NORTH	0.10	ASP	24	1
		COUNTY LINE	3.61	ASP	24	

January 24, 2019

and the second 
HAMBLEN COUNTY
2018 ROAD LIST

		2018 ROAD LIST				
			LENGTH	SURFACE	SURFACE WIDTH	CLASS
OAD	BEGINNING	ENDING	MI 0.17	ASP	12	4
ISHER RD.	DALTON FORD	DEAD END	0.17 0.26	ASP	20	2
ISHERMAN DR.	BOAT DOCK ROAD	DEAD END	0.26	ASP	24	1
ISHING ROD LN.	CUL-DE-SAC	CUL-DE-SAC		ASP	24	1
	POINTE DRIVE	CUL-DE-SAC	0.05 0.07	ASP	22	2
	JULIAN AVENUE			ASP	23	2
LOYD HALL DR.	CHEROKEE PARK ROAD	HAMBLEN BOAT DOCK	0.76	ASP	24	1
OWLER DR.	HARBOR DRIVE	CUL-DE-SAC	0.56	ASP	18	2
OVVLER DR.	BRADY DRIVE	WOODS DRIVE	0.59		24	- 1
OX DR. OX TROTT LN.	COTTON TAIL LANE	CUL-DE-SAC	0.12	ASP	24	1
	CROSSWINDS DR.	CUL-DE-SAC	0.04	ASP	24	1
	MEADOW LAND DRIVE	CUL-DE-SAC	0.34	ASP	24 18	2
	NORTH 3RD STREET	DEAD END	0.15	ASP	18	2
RANK BROOKS RD.	CEDAR HILL ROAD	KEETOOWAH TRAIL	0.92	ASP		2
RANK HODGE RD.	JAYBIRD ROAD	FRED ROAD	0.11	ASP	17	2
FRANK RD.	FISH HATCHERY	BENT CREEK	1.41	ASP	18	2
FRED MARSHALL RD.	JAYBIRD ROAD	FRANK ROAD	0.12	ASP	16	
FRED RD.	•••••	CUL-DE-SAC	0.25	ASP	16	3
FULLER DR.		BROYLES LANE	0.26	ASP	20	2
GABY CIR.	BROYLES LANE	CUL-DE-SAC	0.10	ASP	24	1
GALA CT.	WINESAP WAY	DEAD END	0.14	ASP	24	1
GARY ST.	RUTHENA CIRCLE	PRATT ROAD	0.48	ASP	20	2
GENTRY RD.	GREENBRIAR	CUL-DE-SAC	0.39	ASP	14	3
GEORGE BYRD RD.	DOVER ROAD	DEAD END	0.12	ASP	20	2
GEORGE ELLIS RD.	CANTER DRIVE	DEAD END	0.04	ASP	14	3
GIDEON RD.	N. 2ND STREET		0.24	ASP	22	2
GILLIAM CIR.	COUNTY LINE		0.06	ASP	24	1
GLEN DEL DR.	CEDAR CREEK ROAD	MARY STREET	0.28	ASP	22	2
GLENN DR.	ANDREW CIRCLE		0.28	ASP	24	
GOLDEN DR.	COLLINSON FORD	NIGHTINGALE	0.43	ASP	20	2
GOVERNOR CIR.	PLEASANT VIEW	DEAD END		ASP	26	1
GRANBY DR.	BROCKLAND DRIVE	BROCKWOOD DRIVE	0.08	ASP	50	1
GRAND DR.	APOSTLE ROAD	EMERALD AVENUE	0.22	ASP	26	1
GRAND UR. GRANDVIEW TRACE	LECONTE STREET	CUL-DE-SAC	0.08		18	2
	11-E	DEAD END	0.15	ASP	24	1
GRAVES LN.		ARC DRIVE	0.26	ASP	24 22	2
GRAY ST.		OLD FORD ROAD	0.30	ASP	_	4
GRAZELAND DR.	FISH HATCHERY	DEAD END	0.03	BST	11	4
GREELY HAUN RD.	LAWSON DRIVE	COPELAND DRIVE	0.22	ASP	22	2
GREEN HILL DR.	11-E	COUNTY LINE	3.21	ASP	22	2
GREENBRIAR RD.	11-12					

		2018 ROAD LIST				
			LENGTH	SURFACE	SURFACE	CLASS
	BEGINNING	ENDING	s - Mi	TYPE	WIDTH	1
ROAD	THREE SPRINGS	CUL-DE-SAC	0.17	ASP	24	3
REENBROOK DR.	OLD KENTUCKY	JAYBIRD ROAD	0,50	ASP	16	3
GREENE RD.		JOE STEPHENS ROAD	1.01	ASP	14	2
GREGG RD.		THOMAS R. JAMES DRIVE	0.08	ASP	20	2
GRETCHEN DR.	E. ECONOMY ROAD	DEAD END	0.54	BST	12	4
GRIGSBY RD.	ENKA HWY.	DEAD END	0.22	ASP	12	4
GROVE DALE DR.	CENTRAL CHURCH	DEAD END	0.05	ASP	20	2
GROVE ST.	GULF STREET	DEAD END	0.26	ASP	14	3
GUINN RD.	PRATT ROAD	GROVE STREET	0.10	ASP	20	2
GULF ST.	11-E	DEAD END	0.33	ASP	10	4
GULLEY LN.	MOUNTAIN ROAD	DEAD END	0.24	ASP	18	2
GUY COLLINS RD.	OLD WITT ROAD	CARROLL ROAD	0.81	ASP	26	1
HALIFAX CIR.	CARROLL ROAD	DEAD END	0.35	ASP	23	2
HAMBLEN DOCK RD.	FLOYD HALL DRIVE	PEMBROOK DRIVE	0.06	ASP	24	1
HAMPSHIRE LN.	CARROLL ROAD		0.23	ASP	14	3
HARBIN CIR.	CHRISTIAN VALLEY ROAD	D. SHORT DRIVE	0.80	ASP	26	1
HARBOR DR.	BRIGHT'S PIKE	CUL-DE-SAC	0.80	ASP	24	1
HARBOR VIEW DR.	SOLOMON RIDGEWAY	CUL-DE-SAC	0.64	ASP	22	2
HARDY RD.	WHITE OAK CHURCH		0.70	ASP	18	2
HARLEY RD.	VALLEY HOME ROAD	DEAD END	0.24	ASP	24	1
HARMONY CIR.	LAKESHORE ROAD	CUL-DE-SAC	0.09	BST	12	4
	SPARKS LANE	STUBBLEFIELD STREET		ASP	24	1
	11-E	GLEN DEL DRIVE	0.66	ASP	24	1
HARVEY DR.	LAKE MEADOW LANE	CUL-DE-SAC	0.07	ASP	16	3
HAYDEN COURT		VAUGHN ROAD	0.27	ASP	20	1
HAYES RD.	PINE BARREN	CUL-DE-SAC	0.21		24	1
HAZELWOOD CIR.	EAST WINDS LANE	CUL-DE-SAC	0.29	ASP	24	1
HEATH WINDS CT.	MAYES RD.	HINDLEY RD.	0.50	ASP	24	1
HEATHCLIFF RD.	WILSON HALE ROAD	DEAD END	0.22	ASP	24 20	2
HELTON LN.	BRITT LANE	SPOUT SPRINGS	0.61	ASP		2
HELTON-GABY RD.	WANDA TERRACE	DEAD END	0.17	ASP	21	1
HENRIETTA DR.		DEAD END	0.12	ASP	24	2
HERBERT HARVILLE DR.	ST. RT. #160	CUL-DE-SAC	0,30	ASP	18	2 1
HERRON DR.		CUL-DE-SAC	0.29	ASP	24	1
HERSHEY DR.	S.R. 344	CEDAR HILL	1.07	ASP	24	
HIAWATHA RD.	PANTHER SPRINGS	DEAD END	0.11	ASP	14	3
HIBISCUS DR.	N. BELLWOOD ROAD	CUL-DE-SAC	0.26	ASP	24	1
HICKORY SHADOW DR.	SHADOW WOOD LANE	CUL-DE-SAC	0.60	ASP	24	1
HICKORY VIEW DR.	SHADOW WOOD LANE	DEAD END	0.05	ASP	24	1
HIGH OAK DR.	MARTINDALE DRIVE					

		2018 ROAD LIST				
		and the second	LENGTH	SURFACE	SURFACE	CLASS
OAD	BEGINNING	ENDING	MI	ASP	18	2
IGHVIEW DR.	LEVANT DRIVE	DEAD END	0.13 0.75	ASP	20	2
ILL TRAIL DR.	SPOUT SPRINGS	LAKEWOOD DRIVE	0.75	ASP	24	1
ILLSIDE CIR.	CHICKASAW DRIVE	DEAD END	0.04	ASP	24	1
INDLEY RD.	HEATHCLIFF RD.	CUL-DE-SAC	0.24	ASP	15	3
INKLE DR.	OLD KENTUCKY	FALCON ROAD	0.30	ASP	12	4
ITE RD.	N. BELLWOOD ROAD	DEAD END	0.04	ASP	18	2
OLDER DR.	MCBRIDE ROAD	JELLICORSE ROAD	0.39	ASP	24	1
OLDWAY ST.	PENDLETON AVENUE	RIPPETOE AVENUE	0.39	ASP	24	1
OLLY TREE LN.	MURRELL ROAD	DEAD END	0.30	ASP	24	1
IOLSTON CREST DR.	OLD FORD ROAD	CUL-DE-SAC	0.14	ASP	18	2
IOLT'S CHURCH RD.	CHEROKEE DRIVE	DEAD END	0.24	ASP	24	1
ONEYSUCKLE LN.	WILDERNESS DRIVE	CUL-DE-SAC	•••=	ASP	24	1
OOVER DR.	LAKE DRIVE	CUL-DE-SAC	0.08	ASP	24	1
ORNER DR.	REED'S CHAPEL ROAD		0.30	ASP	22	2
OSKINS RD.	JERRY DRIVE	WHIPPOORWILL DRIVE	0.22	ASP	17	3
OWARD-ALLEN RD.	WITT ROAD	COUNTY LINE	0.50		22	2
	GREENBRIAR ROAD	COUNTY LINE	0.46	ASP ASP	24	1
IULLS MILL RD. IUMMINGBIRD LN.	WARRENSBURG RD.	CUL-DE-SAC	0.16	ASP	24	2
UNITER RD.	COUNTY LINE	CITY LIMITS	0.80	ASP ASP	16	- 3
IVATT LN.	STAGECOACH ROAD	DEAD END	0.26	ASP	12	4
DA MOYERS RD.	LAKEWAY ROAD	DEAD END	0.20	ASP	15	3
	LONGS FERRY ROAD	TANASI TRAIL	0.39	ASP	22	2
NMAN BEND RD.	KIDWELL CHURCH ROAD	KIDWELL RIDGE ROAD	1.63	ASP	13	4
RONWOOD DR.	BUELL STREET	DEAD END	0.34	ASP	15	3
	CANNERY ROAD	SILVER CITY ROAD	0.15		24	1
	KIDWELL RIDGE ROAD	CUL-DE-SAC	0.48	ASP	19	1
	OLD KENTUCKY	DEAD END	0.17	ASP	22	2
	SPENCER HALE	BY PASS 32	1.02	ASP ASP	24	1
ACOBS RD.	HORNER DRIVE	CUL-DE-SAC	0.04		16	3
ACQULIN ST.	PANTHER CREEK ROAD	DEAD END	0.29	ASP	10	4
IAMES CLINE RD.	WHITE HORN CREEK ROAD	DEAD END	0.43	ASP	20	2
ANEWAY HOLLOW RD.	SHINBONE ROAD	LITTLE MOUNTAIN ROAD	0.69	ASP	20 18	2
ARRELL RD.	WHETSEL ROAD	MOUNTAIN VALLEY ROAD	1.40	ASP	22	2
IARRELL-RAY RD.	OLD KENTUCKY ROAD	CITY LIMITS	1.52	ASP	22 15	3
JAYBIRD RD.	MCBRIDE ROAD	DEAD END	1.03	BST	15	2
JELLICORSE RD.	FOX DRIVE	DEAD END	0.11	ASP	24	1
JENNY LN.	DOGWOOD LANE	COUNTY LINE	0.24	ASP		1
JERRY DR.	HOLLY TREE LANE	CUL-DE-SAC	0.11	ASP	24	1

					and a second	THE REPORT OF MANUAL PROPERTY OF THE PARTY OF T
			LENGTH	SURFACE		
ROAD	BEGINNING	ENDING	- Mi 🔔	TYPE	24	1
JESSIE LN.	BEACON LIGHT	CUL-DE-SAC	0.14	ASP	24 24	1
JOANNE CIR.	CORBIN DRIVE	NORTON DRIVE	0.08	ASP	24 18	2
JOE STEPHENS RD.	KIDWELLS RIDGE	DEAD END	1.43	ASP	12	2 A
JOHN HENRY RD.	SILVER CITY	E. SUN STREET	0.11	BST ASP	24	-1
JOLLEY CT.	HARBOR DRIVE	CUL-DE-SAC	0.07		24 24	1
JONATHAN DR.	DAN DRIVE	CUL-DE-SAC	0.35	ASP	24 24	1
JONES-FRANKLIN RD.	CITY LIMITS	STAPLETON ROAD	0.15	ASP	24 22	2
JULIAN AVE.	KIDWELL RIDGE ROAD	DEAD END	0.42	ASP		2
JUNCTION LN.	SULPHUR SPRINGS	DEAD END	0.11	ASP	18	2
JUNIPER LN.	WINDFIELD DR.	CUL-DE-SAC	0.08	ASP	24	1
KALEY DR.	FRANK HODGE ROAD	CUL-DE-SAC	0.45	ASP	24	1
ATHRYN CIR.	GREENBRIAR	DEAD END	0.09	ASP	24	1
KATIE LN.	SHANDEE LANE	CUL-DE-SAC	0.10	ASP	24	1
	BETH DRIVE	CHRISTINE LANE	0.32	ASP	24	1
	FRANK HODGE ROAD	CUL-DE-SAC	0.17	ASP	24	1
	DEARING ROAD	CUL-DE-SAC	0.32	ASP	22	2
	LEEPERS FERRY	RIVER ROAD	0.31	ASP	12	0
KELLER RD.	LAKESHORE ROAD	NAVAHO TRAIL	0.22	ASP	18	2
KEN LN.	LAKEWAY ROAD	DEAD END	0.52	ASP	24	1
KIDWELLS CHURCH RD.	KIDWELLS CHURCH ROAD	11-E	3.82	ASP	24	1
KIDWELLS RIDGE RD.	KIDWELL RIDGE ROAD		0.38	ASP	24	1
			0.47	ASP	20	2
KINGSWOOD DR.		DEAD END	0.05	ASP	17	2
KINNEY ST.	N. MOORE ROAD	CUL-DE-SAC	0.25	ASP	24	1
KNOLLGATE CT.	BRITTON LANE	CUL-DE-SAC	0.22	ASP	14	3
LADREW LN.		CUL-DE-SAC	0.28	ASP	24	1
LAINEY JANE CT.	ST. CLAIR ROAD	DEAD END	0.51	ASP	20	2
LAKE DR.	BRIGHT'S PIKE	CUL-DE-SAC	0.23	ASP	24	1
LAKE FOREST DR.	OLD KENTUCKY	CUL-DE-SAC	0.08	ASP	22	2
LAKE FRONT DR.	LAKEMONT CIRCLE	HARBOR VIEW DR.	0.14	ASP	24	1
LAKE MEADOW LN.	SOLOMON RIDGEWAY	HARBOR VIEW DR.	0.80	ASP	24	1
LAKE PARK CIR.	HIAWATHA DRIVE	CUL-DE-SAC	0.30	ASP	24	1
LAKE POINT DR	TIMBERCREST DRIVE		0.63	ASP	24	1
LAKEMONT CIR.	BRIGHT'S PIKE	BRIGHT'S PIKE	2.28	ASP	24	1
LAKESHORE RD.	CEDAR HILL ROAD		2.28	ASP	25	1
LAKEWAY RD.	CHEROKEE DRIVE			ASP	20	2
	HILL TRAIL DRIVE	HILL TRAIL DRIVE	0.50			1
LAKEWOOD DR.			O 44	VCD	74	
LAKEWOOD DR. LAKINS DR.	SOUTHERN TERRACE	DEAD END HINKLE DRIVE	0.11 0.24	ASP ASP	24 18	2

January 24, 2019

HAMBLEN COUNTY
2018 ROAD LIST

			LENGTH	SURFACE	SURFACE	CLASS
ROAD	BEGINNING	ENDING	MI 0.117	BST	18	2
ANE ST.	SLOAT CIRCLE	STUBBLEFIELD	0.17 0.18	ASP	18	2
ANGDON RD.	ST. PAUL ROAD	BUXTON ROAD		ASP	18	2
ANIER DR.	HUNTER ROAD	CUL-DE-SAC	0.31	ASP	24	1
ARCH CIR.	CANTERBURY DRIVE	CUL-DE-SAC	0.05	ASP	22	2
AURA DR.	EMERALD AVENUE	CUL-DE-SAC	0.12	ASP	20	2
AVERN CIR.	LANIER DRIVE	LANIER DRIVE	0.40	ASP	18	2
AWSON RD.	COPPER RIDGE	JAYBIRD ROAD	0.57	ASP	17	2
EADVALE RD.	POWER ROAD	COUNTY LINE	0.56		24	1
EBANON CHURCH RD.	GREENBRIAR ROAD	ALLEN ROAD	1.60	ASP	24 26	1
ECONTE ST.	CELESTE AVE.	RIDGEMONT DR.	0.30	ASP	20	1
EDEAN DR.	JOE STEPHENS ROAD	JOE STEPHENS ROAD	0.49	ASP	24 24	1
EE RIDGE RD	KIDWELLS CHRUCH RD.	CUL-DE-SAC	0.21			1
EEANN DR.	SAVANNAH DRIVE	CUL-DE-SAC	0.17	ASP	24	2
EEPERS FERRY RD.	OLD WHITE PINE	COUNTY LINE	3.95	ASP	20	2
EEWOOD DR.	RAVENWOOD DRIVE	CUL-DE-SAC	0.04	ASP	24	
EIA DR.	HENRIETTA	OLD KENTUCKY ROAD	0.24	ASP	21	2
EOLA ST.	MAXINE STREET	THOMPSIE DRIVE	0.16	ASP	24	1
		CUL-DE-SAC	0.33	ASP	22	2
LESLIE DR. LEVANT DR.	RARITAN DRIVE	DEAD END	0.13	ASP	22	2
	ALPHA VALLEY HOME ROAD	DEAD END	0.10	ASP	20	2
	HORNER DRIVE	DEAD END	0.05	ASP	24	1
LILA ST.	BRUCE STREET	DEAD END	0.05	ASP	15	3
LILAC ST.	WISTERIA DRIVE	CUL-DE-SAC	0.10	ASP	24	1
LILLY LN.		KINGSWOOD DRIVE	0.10	ASP	20	2
LINDA ST.	MILBURN STREET	DEAD END	0.05	ASP	18	2
LINE ST.		CUL-DE-SAC	0.07	ASP	22	2
LINWOOD LN.	WARRENSBURG ROAD	SILVER CITY ROAD	2.62	ASP	20	2
LITTLE MOUNTAIN RD.	MAYES ROAD	DEAD END	0.07	ASP	24	1
LITZ DR.		CUL-DE-SAC	0.17	ASP	24	1
		CUL-DE-SAC	0.15	ASP	24	1
LOCUST GROVE COURT			0.15	ASP	17	3
LON CIR.		WINCHESTER AVENUE	0.24	ASP	24	1
LONESOME OAK LN.	BROWNING WAY	SPENCER HALE	1,19	ASP	23	2
LONG CREEK RD.		INDIAN TRAIL	0.46	ASP	21	2
LONGS FERRY RD.	MACEDONIA ROAD		0.02	ASP	16	3
LONGSTREET RD.	SOUTH FORK CIRCLE		0.30	ASP	18	2
LONNIE CIR.	FISH HATCHERY		0.09	ASP	20	2
LORI LN.	FERN CIRCLE		1.37	ASP	23	2
LOWE DR.	CEDAR HILL ROAD	FRANK HODGE ROAD	1.57			

January 24, 2019

$\frown$
HAMBLEN COUNTY
2018 ROAD LIST

BEGINNING ST, RT. 160 WELLINGTON BLVD.	ENDING SPRINGVALE ROAD	LENGTH	SURFACE TYPE	SURFACE WIDTH	CLASS
ST. RT. 160			and the second	WIDTH	ULA33
ST. RT. 160	SPRINGVALE ROAD			04	4
WELLINGTON BLVD.		0.54	ASP	24	1
	CUL-DE-SAC	0.04	ASP	24	3
OLD RUSSELLVILLE PIKE	VAUGHN ROAD	0.09	ASP	16	3
BRIGHT'S PIKE	DEAD END	0.24	ASP	11	4
	DEAD END	0.12	ASP	24	2
CHEROKEE DRIVE	LONGS FERRY ROAD				2
	LEDEAN DRIVE				•
	DEAD END				2
	CUL-DE-SAC	0.25			1
	CUL-DE-SAC	0.15			2
	MANLEY COURT CIR. W.	0.15	ASP		2
	DEAD END	0.16	ASP		_
	CUL-DE-SAC	0.17	ASP	—	2
	AIR PARK BLVD.	2.76	ASP	22	2
	CUL-DE-SAC	0.09	ASP	24	1
		0.40	ASP	24	1
		0.09	ASP	24	1
	•		ASP	20	2
				24	1
			ASP	24	1
· ··· <b>-</b> · · · · · · · · · · · · · · · · · · ·	_		ASP	24	1
				14	3
		-		24	1
					1
	-				2
HUNTER ROAD					1
STATE HWY. 160	• ·				1
BARBARA DRIVE					1
BROCKLAND DRIVE					1
OLD FORD ROAD					2
W. ECONOMY ROAD	CHEROKEE DRIVE				2
FERNWOOD CHURCH	COUNTY LINE				2
SPRINGVALE ROAD	OLD LOWLAND ROAD				
	OLD RUSSELLVILLE PIKE				2
	CAMERON ROAD	0.54			1
	CUL-DE-SAC	0.15			1
	DEAD END	0.36	ASP		3
	LOWLAND PIKE	0.31	ASP		2
	CUL-DE-SAC	0.59	ASP	21	2
	NAOMI DRIVE SULPHUR SPRINGS MURRELL ROAD 11-E MANLEY COURT CIR. E. 11-E SEVEN OAKS DRIVE VALLEY HOME ROAD MT. VISTA DRIVE ARCHER CIRCLE LAKE DRIVE KIDWELL'S RIDGE RPAD OLD KENTUGKY KIDWELL'S RIDGE RPAD OLD KENTUGKY KIDWELL'S RIDGE GLEN-DEL DRIVE LONG CREEK ROAD MARY STREET BARBARA DRIVE HUNTER ROAD STATE HWY. 160 BARBARA DRIVE BROCKLAND DRIVE OLD FORD ROAD W. ECONOMY ROAD FERNWOOD CHURCH	OLD WINTE FINE ROADLONGS FERRY ROADCHEROKEE DRIVELEDEAN DRIVENAOMI DRIVELEDEAN DRIVESULPHUR SPRINGSDEAD ENDMURRELL ROADCUL-DE-SAC11-EDEAD ENDSEVEN OAKS DRIVECUL-DE-SACVALLEY HOME ROADAIR PARK BLVD.VALLEY HOME ROADAIR PARK BLVD.MT. VISTA DRIVECUL-DE-SACARCHER CIRCLEYOUNG AVENUELAKE DRIVECUL-DE-SACARCHER CIRCLEYOUNG AVENUELAKE DRIVECUL-DE-SACKIDWELL'S RIDGE RPADSUNSET STRIPOLD KENTUGKYHIGH OAK DRIVEKIDWELLS RIDGEDEAD ENDGLEN-DEL DRIVETHOMPSIE DRIVELONG CREEK ROADDEAD ENDMARY STREETHARVEY DRIVEBARBARA DRIVESHAVER DRIVEHUNTER ROADCUL-DE-SACBARBARA DRIVESHAVER DRIVEBARBARA DRIVESHAVER DRIVEBROCKLAND DRIVEBROCKWOOD DRIVEOLD FORD ROADCUL-DE-SACW. ECONOMY ROADCHEROKEE DRIVEFERNWOOD CHURCHCOUNTY LINESPRINGVALE ROADOLD LOWLAND ROAD11-EOLD RUSSELLVILLE PIKEPANTHER CREEKCAMERON ROADWINESAP WAYCUL-DE-SACCARLANNA DRIVEDEAD ENDLOWLAND PIKECOWLAND PIKE	OLD WHITE PINE ROADLONGS FERRY ROAD2.45CHEROKEE DRIVELEDEAN DRIVE0.06SULPHUR SPRINGSDEAD END0.36MURRELL ROADCUL-DE-SAC0.2511-ECUL-DE-SAC0.15MANLEY COURT CIR. E.MANLEY COURT CIR. W.0.1611-EDEAD END0.16SEVEN OAKS DRIVECUL-DE-SAC0.17VALLEY HOME ROADAIR PARK BLVD.2.76MT. VISTA DRIVECUL-DE-SAC0.09ARCHER CIRCLEYOUNG AVENUE0.40LAKE DRIVECUL-DE-SAC0.09KIDWELL'S RIDGE RPADSUNSET STRIP0.10OLD KENTUCKYHIGH OAK DRIVE0.22KIDWELLS RIDGEDEAD END0.04GLEN-DEL DRIVETHOMPSIE DRIVE0.13LONG CREEK ROADDEAD END0.24MARY STREETHARVEY DRIVE0.26BARBARA DRIVESHAVER DRIVE0.04HUNTER ROADCUL-DE-SAC0.42BARBARA DRIVESHAVER DRIVE0.06HUNTER ROADCUL-DE-SAC0.42BARBARA DRIVESHAVER DRIVE0.15BROCKLAND DRIVESHAVER DRIVE0.16OLD FORD ROADCUL-DE-SAC0.12W. ECONOMY ROADCHEROKEE DRIVE2.86FERNWOOD CHURCHCOUNTY LINE0.93SPRINGVALE ROADOLD LOWLAND ROAD2.1311-EOLD RUSSELLVILLE PIKE0.93SPRINGVALE ROADOLD LOWLAND ROAD2.1311-EOLD RUSSELLVILLE PIKE0.93SPRI	OLD WHITE PINE ROADDENS DEADCHEROKEE DRIVELONGS FERRY ROAD2.45ASPNAOMI DRIVELEDEAN DRIVE0.06ASPSULPHUR SPRINGSDEAD END0.36ASPMURRELL ROADCUL-DE-SAC0.25ASP11-ECUL-DE-SAC0.15ASP11-EDEAD END0.16ASPSEVEN OAKS DRIVECUL-DE-SAC0.17ASPVALLEY HOME ROADAIR PARK BLVD.2.76ASPMT. VISTA DRIVECUL-DE-SAC0.09ASPMT. VISTA DRIVECUL-DE-SAC0.09ASPKIDWELLS RIDGE RPADSUNSET STRIP0.10ASPKIDWELLS RIDGE RPADDEAD END0.04ASPKIDWELLS RIDGE RPADDEAD END0.04ASPKIDWELLS RIDGE ROADDEAD END0.04ASPMARY STREETHARVEY DRIVE0.26ASPMARY STREETHARVEY DRIVE0.26ASPBARBARA DRIVESHAVER DRIVE0.34ASPBARBARA DRIVESHAVER DRIVE0.15ASPBARBARA DRIVESHAVER DRIVE0.66ASPBARBARA DRIVEBROCKWOOD DRIVE0.06ASPBARBARA DRIVESHAVER DRIVE0.15ASPBARBARA DRIVESHAVER DRIVE0.66ASPBARBARA DRIVESHAVER DRIVE0.66ASPBARBARA DRIVESHAVER DRIVE0.66ASPBARBARA DRIVEDEAD END0.66ASPBARBARA DRIVEDEAD END0.66ASP <td>OLD WHITE PINE ROAD         DERCE TRY ROAD         2.45         ASP         20           CHEROKEE DRIVE         LONGS FERRY ROAD         2.45         ASP         24           SULPHUR SPRINGS         DEAD END         0.36         ASP         18           MURRELL ROAD         CLI-DE-SAC         0.25         ASP         24           11-E         CUL-DE-SAC         0.25         ASP         22           11-E         DEAD END         0.16         ASP         22           SEVEN OAKS DRIVE         CUL-DE-SAC         0.17         ASP         24           VALLEY HOME ROAD         AIR PARK BLVD.         2.76         ASP         24           VALLEY HOME ROAD         AIR PARK BLVD.         2.76         ASP         24           LAKE DRIVE         CUL-DE-SAC         0.09         ASP         24           LAKE DRIVE         CUL-DE-SAC         0.09         ASP         24           KIDWELL'S RIDGE RPAD         ULABE ND         0.04</td>	OLD WHITE PINE ROAD         DERCE TRY ROAD         2.45         ASP         20           CHEROKEE DRIVE         LONGS FERRY ROAD         2.45         ASP         24           SULPHUR SPRINGS         DEAD END         0.36         ASP         18           MURRELL ROAD         CLI-DE-SAC         0.25         ASP         24           11-E         CUL-DE-SAC         0.25         ASP         22           11-E         DEAD END         0.16         ASP         22           SEVEN OAKS DRIVE         CUL-DE-SAC         0.17         ASP         24           VALLEY HOME ROAD         AIR PARK BLVD.         2.76         ASP         24           VALLEY HOME ROAD         AIR PARK BLVD.         2.76         ASP         24           LAKE DRIVE         CUL-DE-SAC         0.09         ASP         24           LAKE DRIVE         CUL-DE-SAC         0.09         ASP         24           KIDWELL'S RIDGE RPAD         ULABE ND         0.04

$\sim$
HAMBLENCOUNTY
2018 ROAD LIST

		2018 ROAD LIST				
			LENGTH		SURFACE WIDTH	CLASS
ROAD	BEGINNING	ENDING	M	TYPE ASP	24	1
	MULLINS	CUL-DE-SAC	0.23	ASP	24	1
MEADOWLAND DR.	KIDWELL RIDGE ROAD	CUL-DE-SAC	0.47	ASP	24	1
MERK ST.	ARCHER CIRCLE	YOUNG AVENUE	0.40	ASP	24	1
MELANIE CIR.	W. PIERCE DRIVE	BYRON DRIVE	0.52	ASP	24	1
	TOM TREECE ROAD	CUL-DE-SAC	0.19	ASP	26	1
MIKE DR.	HALIFAX CIRCLE	HALIFAX CIRCLE	0.17	ASP	18	2
MILBURN ST.	CITY LIMITS	DEAD END	0.12		15	3
MILL RUN RD.	CANEY FORK ROAD	COUNTY LINE	0.11	ASP	13	4
MILL WHEEL RD.	PAPERMILL DRIVE	DEAD END	0.13	ASP	24	1
MILLRACE RD.	PANTHER CREEK ROAD	CUL-DE-SAC	0.21	ASP	24 24	1
MILLACE ND. MILLSTONE DR.	CREEKSIDE DRIVE	BROOKVIEW DRIVE	0.33	ASP		1
MILLSTONE DR. MILTON RIDGE COURT	LEE RIDGE RD.	CUL-DE-SAC	0.05	ASP	24	3
	BOATMANS MOUNTAIN ROAD	DEAD END	0.48	ASP	15	3
MIMOSA DR.	HARLEY ROAD	DEAD END	0.16	ASP	14	-
MINERAL HILLS RD.	THREE SPRINGS ROAD	DEAD END	0.12	ASP	14	3
MISTY DR.		DEAD END	0.56	ASP	24	1
MISTY HILL LN.	SULPHUR SPRINGS	CUL-DE-SAC	0.07	ASP	24	1
MISTY WOOD DR.	STAGECOACH ROAD	N, MOORE ROAD	0.79	ASP	20	2
MOORE RD.	MOORE ROAD	NORTH STREET	0.31	ASP	18	2
MOORE RD. N.	REEDS CHAPEL	CITY LIMITS	0.68	ASP	24	1
MORELOCK RD.	CLAUDE COLLINS ROAD	CITY LIMITS	0.30	ASP	18	2
MORGAN RD.	PANTHER CREEK	CUL-DE-SAC	0.34	ASP	24	1
MOUNTAIN LAUREL RD.		COUNTY LINE	2.62	ASP	18	2
MOUNTAIN RD.		COUNTY LINE	3.05	ASP	23	2
MOUNTAIN VALLEY RD.	SILVER CITY ROAD	WINDCREST DRIVE	0.14	ASP	24	1
MOYER LN.		CUL-DE-SAC	0.23	ASP	24	1
MT. VISTA DR.	WARRENSBURG ROAD	THREE SPRINGS	2.35	ASP	22	2
MULLINS RD.	ST. CLAIR ROAD	CAMERON ROAD	0.90	ASP	23	2
MURRELL RD.	PANTHER DRIVE	DEAD END	0.31	ASP	11	4
MUSICK RD.	STUFFEL ROAD	THOMPSON CREEK ROAD	1.53	ASP	22	2
MUSSER RD.	CARROLL ROAD		0.29	ASP	3	3
MYERS RD.	CEDAR CREEK ROAD		0.37	ASP	24	1
NAOMI DR.	DEER RIDGE DRIVE	CUL-DE-SAC DEAD END	0.14	ASP	14	3
NATHAN DR.	SPENCER HALE		0.37	ASP	20	2
NAVAHO TRL	1 <b>1-</b> E		0.13	ASP	17	3
NEBLETT RD.	OLD WITT ROAD		1.50	ASP	22	2
NEEDMORE RD.	ST. CLAIR ROAD	THREE SPRINGS ROAD	0.07	ASP	24	1
NEIL CIR.	PORTRUM DRIVE	CUL-DE-SAC	1.28	ASP	18	2
NELSON SCHOOL RD.	ALPHA VALLEY HOME ROAD	VALLEY HOME ROAD	1.20			

HAMBLEN COUNTY
2018 ROAD LIST

			UENCOLUMBA	SURFACE	SURFACE	
ROAD	BEGINNING	ENDING	. MI	TYPE	WIDTH	CLASS
NENA CIR.	KIMBERLY DRIVE	KIMBERLY DRIVE	0.29	ASP	24	1
NEUHOFF RD.	ENKA HWY.	DEAD END	0.42	ASP	20	2
NEW POPLAR RIDGE RD.	OLD POPLAR RIDGE ROAD	CUL-DE-SAC	0.04	ASP	24	1
NEWBERRY ST.	GREENBRIAR ROAD	CLAUDETTE ROAD	0.08	ASP	24	2
NICELY AVE.	OLD RUSSELLVILLE PIKE	DODSON FERRY ROAD	0.13	ASP	18	2
NICHOLSON RD.	OLD RUSSELLVILLE PIKE	OLD RUSSELLVILLE PIKE	0.32	ASP	17	3
NIGHTINGALE ST.	GOLDEN DRIVE	COLLINSON FORD	0.1 <del>9</del>	ASP	24	1
NOES CHAPEL RD.	BRITT LANE	BOATMAN'S MOUNTAIN	1.25	ASP	24	1
NOLEN RD.	HOLT'S CHURCH ROAD	DEAD END	0.10	ASP	12	4
NORLAND DR.	DANBURY DRIVE	ASHFORD DRIVE	0.06	ASP	24	1
NORTH ST.	N. MOORE ROAD	DEAD END	0.07	ASP	18	2
NORTHBROOK DR.	NOES CHAPEL ROAD	DENEEN LANE	0.29	ASP	24	1
NORTHUEW DR.	SPOUT SPRINGS	DENEEN LANE	0.37	ASP	24	1
NORTHWIEW DR.	BRIGHT'S PIKE	BRIGHT'S PIKE	0.25	ASP	24	1
NORTON DR.	CORBIN DRIVE	JOANNE CIRCLE	0.39	ASP	24	1
OAK DALE LN.	BRIGHT'S PIKE	PAPERMILL ROAD	0.16	ASP	15	3
	STANSBERRY	CUL-DE-SAC	0.22	ASP	24	1
OAK TRACE DR.		CUL-DE-SAC	0.10	ASP	22	2
OAKCREST DR.		DEAD END	0.21	BST	10	4
O'DONOGHUE RD.		CUL-DE-SAC	0.20	ASP	18	2
OLD CEDAR LN.	BRIGHT'S PIKE	GRAZELAND DRIVE	0.72	ASP	22	2
OLD FORD RD.	ENKA HWY.	COUNTY LINE	0.35	ASP	10	4
OLD HIGHWAY 160	SULPHUR SPRINGS	DEAD END	0.15	BST	14	3
OLD HOLLOW RD.	BRIGHT'S PIKE ROAD	CEDAR CREEK ROAD	3.35	ASP	24	1
OLD KENTUCKY RD.	ST. PAUL ROAD ST. RT. #160	ST. PAUL ROAD DEAD END	0.61	ASP	20	2
OLD LOWLAND RD.	CENTRAL CHURCH	DEAD END	0.50	ASP	16	3
OLD OAK LN.		NEW POPLAR RIDGE ROAD	0.50	ASP	20	2
OLD POPLAR RIDGE RD.	11-E 11-E	11-E	0.50	ASP	20	2
OLD RUSSELLVILLE PK.	BRADY ROAD		0.32	ASP	16	3
OLD STAGE RD.	DAVY CROCKETT PKWY.	CONTY LINE	2.11	ASP	22	2
OLD WHITE PINE RD.	SOUTH CUMBERLAND	DAVY CROCKETT PKWY.	1.80	ASP	22	2
OLD WITT RD.	INMAN BEND	APPLETREE CIRCLE	0.11	ASP	24	1
ORCHARD GROVE LN.		CUL-DE-SAC	0.09	ASP	24	
ORIOLE CT.		DEAD END	0.12	ASP	24	1
OSPREY DR.		CUL-DE-SAC	0.37	ASP	24	1
OUTLOOK TRAIL	TURNER'S LANDING RD.	EMERALD AVENUE	0.08	ASP	26	1
OVERVIEW DR.		CUL-DE-SAC	0.10	ASP	24	1
OXFORD CIR.		RAUN RD.	1.31	ASP	24	1
PANTHER CREEK RD.	CEDAR HILL ROAD		1.01			

HAMBLEN COUNTY
2018 ROAD LIST

		2018 ROAD LIST				
			LENGTH	SURFACE	SURFACE	CLASS
ROAD	BEGINNING.	ENDING SCHOOL SHE		ASP	24	1
PANTHER SPRINGS RD.	OLD STAGE RD.	11-E	0.36 0.18	ASP	15	3
PAPER MILL DR.	BRIGHT'S PIKE	DEAD END	0.18	ASP	24	1
PARK PLACE DR.	OLD KENTUCKY RD.	CUL-DE-SAC	0.17	ASP	22	2
PARK VIEW DR.	PEACE DRIVE	CUL-DE-SAC		ASP	20	2
PARKWAY CHURCH RD.	OLD KENTUCKY	DEAD END	0.17	ASP	22	2
PARKWAY DR.	OLD KENTUCKY	CUSTER DRIVE	0.28	ASP	22	2
PARRISH CIR.	JAYBIRD ROAD	JAYBIRD ROAD	0.22	ASP	12	4
PATTERSON DR.	FRANK HODGE ROAD	CUL-DE-SAC	0.12	ASP	22	2
PEACE DR.	LAKE DRIVE	COPPER RIDGE ROAD	1.03	ASP	22	2
PEARL DR.	PARKWAY DRIVE	DEAD END	0.05	ASP	22	- 1
PEMBROOK DR.	WINDSOR ROAD	BRIGHTON LANE	0.36		22	2
PENDLETON AVE.	HOLDWAY STREET	SYKES ROAD	0.25	ASP	22	- 1
PHILLIP LN.	ALISHA AVE.	CUL-DE-SAC	0.19	ASP	24 22	2
PHYLLIS	GLENN DRIVE	ANDREW CIRCLE	0.32	ASP	24	1
PIERCE DR. W.	BYRON DRIVE	LEBANON CHURCH ROAD	0.48	ASP	12	4
PILGRAM RD.	NOES CHAPEL ROAD	DEAD END	0.18	ASP	24	
PIN OAK DR.	SEVEN OAKS DRIVE	CUL-DE-SAC	0.27	ASP		1
PINE BARREN DR.	MOUNTAIN LAUREL	CUL-DE-SAC	0.27	ASP	24 24	1
PINE BROOKE RD.		SOUTH CUMBERLAND	1.22	ASP	24	
PINEWOOD CIR.	BULLARD DRIVE	BULLARD DRIVE	1.12	ASP		2
PINKNEY CIR.	THOMASON LANE	DEAD END	0.08	ASP	20	2
PLANTATION DR.	BRIGHT'S PIKE	BRIGHT'S PIKE	0.66	ASP	24	2
PLEAS SENTER RD.	LEBANON CHURCH ROAD	DEAD END	0.13	ASP	22	2
PLEAS SENTER RD. PLEASANT RIDGE RD.	ALPHA VALLEY HOME	COUNTY LINE	0.47	ASP	20	2
	PRATT ROAD	ALLEN ROAD	0.51	ASP	24	1
PLEASANT VIEW DR.	CHERRYBROOK	DEAD END	0.08	ASP	24	1
PLUM CT.	RINES ROAD	CUL-DE-SAC	0.46	ASP	24	4
POINTE DR.	GREENBRIAR ROAD	COUNTY LINE	0.18	ASP	24	1
PONDER DR.	CEDAR HILL ROAD	CUL-DE-SAC	0.39	ASP	20	2
POPLAR SPRINGS RD.	SUSONG DRIVE	CUL-DE-SAC	0.12	ASP	24	1
PORTRUM DR.	SUBLETT ROAD	DEAD END	0.21	BST	10	4
POTTER RD.	LEEPERS FERRY	COUNTY LINE	0.54	ASP	24	1
POWERS RD.	LAKESHORE ROAD	CEDAR HILL ROAD	1.44	ASP	22	2
PRATT RD.	PLEASANT VIEW DRIVE	CUL-DE-SAC	0.08		22	2
PRESIDENT CIR.	GREENBRIAR ROAD	CUL-DE-SAC	0.06	ASP	24	1
PRIMROSE CIR.	KIDWELL RIDGE ROAD	TERRI STREET	0.20	ASP	18	2
PRISCILLA ST		CUL-DE-SAC	0.19	ASP	24	1
PRYOR'S PASSING		WARRENSBURG ROAD	1.25	ASP	19	2
PULLEN RD.	STAGECOACH ROAD	••••••• = -				

HAMBLEN COUNTY
2018 ROAD LIST

			a conversed on the standard of	SURFACE	SURFACE	CLASS
ROAD	BEGINNING	ELENDING CONTRACTOR	M	ASP	24	1
QUAIL HOLLOW RD.	INMAN BEND	DEER RIDGE DRIVE	0.16	ASP	24	1
QUENTIN CIR.	CORBIN DRIVE	CUL-DE-SAC	0.08 0.17	ASP	26	1
RAINBOW CIR.	RODDY DRIVE	DEAD END	1.40	ASP	20	2
RALPH RAY RD.	MOUNTAIN VALEY	STAGECOACH	0.34	ASP	24	1
RAMBLIN RD.	WENDY CIRCLE	CITRUS LANE	0.34	ASP	24	1
RAMONA CIRCLE	RUTHENA CIRCLE	CUL-DE-SC	0.20	ASP	20	2
RANDOLPH DR.	ENGLISH STREET	CUL-DE-SAC	0.34	ASP	18	2
RARITAN DR.	FISH HATCHERY		0.25	ASP	12	4
RAUN RD.	PANTHER CREEK	PANTHER CREEK	0.15	ASP	20	2
RAVEN RD.	OLD KENTUCKY	CUL-DE-SAC	0.25	ASP	24	- 1
RAVENWOOD DR.	COTTONWOOD LANE	WOODWAY DRIVE		ASP	24	1
REBECCA LN.	SHAVER DRIVE	BARBARA DRIVE	0.20	ASP	24	1
RED BIRD ST.	INMAN BEND	CUL-DE-SAC	0.20	ASP	24	1
RED BUD DR.	COTTONWOOD LANE	RED OAK DRIVE	0.10	ASP	24	1
RED DR.	PARK PLACE DR.	CUL-DE-SAC	0.04	ASP	24	1
RED FOX AVE.	SULPHUR SPRINGS	SYKES ROAD	0.19	ASP	24	1
RED OAK DR.	PINEWOOD CIRCLE	BRENTWOOD DRIVE	0.26		20	2
REEDS CHAPEL RD.	DAVID CROCKETT PARKWAY	JAYBIRD	1.99	ASP	22	2
REGGIE DR	BOUNDS DRIVE	DEAD END	0,10	ASP ASP	24	
REMMINGTON DR.	LONESOME OAK	CUL-DE-SAC	0.34	ASP	17	3
RENO DR.	JENNY LANE	DEAD END	0.09	ASP	22	2
REX DR.	KEN LANE	LAKESHORE ROAD	0.14		13	4
REYNOLDS RD.	TOM TREECE ROAD	DEAD END	0.32	ASP	13	1
RHETT CIR.	SCARLETT DRIVE	SCARLETT DRIVE	0.25	ASP	26	1
RIDGEMONT DR.	CHRISTMAS DRIVE	LECONTE	0.35	ASP	20 18	2
RINES RD.	POINTE DRIVE	LEBANON CHURCH	0.30	ASP	22	2
RIPPETOE AVE.	HOLDWAY STREET	SYKES ROAD	0.30	ASP	22	2
RITA CIR.	WILDERNESS	CUL-DE-SAC	0.26	ASP	22	1
RIVER PATH	SPENCER HALE RD.	FISHING ROD LN.	0.49	ASP	24 22	2
RIVER RD.	SPENCER HALE	COUNTY LINE	1.44	ASP		2
RIVER VIEW DR.	BEECHHURST AVENUE	ST. PAUL ROAD	0.38	ASP	20	2
ROBERT WATKINS RD.	TARR ROAD	COUNTY LINE	0.21	ASP	20	2
ROBIN CIR.	ROBINSON CREEK ROAD	ROBINSON CREEK ROAD	0.86	ASP	18	2
ROBINSON CREEK RD.	SPRINGVALE ROAD	FISH HATCHERY ROAD	1.11	ASP	20	2 1
ROBLEE RD.	SOUTH CUMBERLAND	DUGGAN ROAD	0.05	ASP	24	-
ROCK CHURCH RD.	LORINO PARK ROAD	CARROLL ROAD	0.13	ASP	16	3
ROCKY TOP DR.	DAMASCUS CIRCLE	DEAD END	0.07	ASP	18	2
RODDY DR.	COUNTRY ROAD	DEAD END	0.85	ASP	24	1
RODDT DR.						

HAMBLEN COUNTY
2018 ROAD LIST

			ENGTHERE	SURFACE	SURFACE	
ROAD	BEGINNING	ENDING	MI	TYPE	WIDTH	CLASS
ROE JUNCTION RD.	VALLEY HOME ROAD	SULPHUR SPRINGS	0.67	ASP	22	2
RONALD DR.	GREENBRIAR ROAD	JERRY DRIVE	0.64	ASP	24	1
ROOSEVELT DR.	NELSON SCHOOL ROAD	DEAD END	0.17	ASP	18	2
ROSA CIR.		ELGIN DRIVE	0.40	ASP	21	2
ROTHERFIELD CT.	WELLINGTON BLVD.	CUL-DE-SAC	0.05	ASP	24	1
	OLD WHITE PINE	SPENCER HALE	1.12	ASP	22	2
ROUSE RD.	N. 2ND STREET	DODSON FERRY ROAD	0.13	ASP	16	3
ROY POTTER RD.	SLOAT CIRCLE	SPARKS LANE	0.08	BST	14	3
ROY ROGERS RD.	PINE BARREN ROAD	CUL-DE-SAC	0.06	ASP	24	1
RUSTIC CIR.	MUSSER ROAD	CUL-DE-SAC	0.72	ASP	24	1
RUTHENA CIR.	S. ECONOMY ROAD	THOMAS R. JAMES DRIVE	0.14	ASP	24	1
RYDER LN.		SEQUOYAH DRIVE	0.41	ASP	24	1
SAGEWOOD DR.		DODSON FERRY ROAD	0.14	ASP	14	3
SALEM AVE.		SAN FRANCISCO DRIVE	0.25	BST	17	3
SALINA'S LN.		DEAD END	0.29	BST	16	3
SAM ADAMS RD.	WHITE OAK GROVE ROAD	DEAD END	0.12	ASP	12	4
SAM KING LN.	ENKA HIGHWAY	SALINA'S DRIVE	0.30	BST	18	2
SAN FRANCISCO DR.	SALINA'S DRIVE	MARIE STREET	0.17	ASP	24	1
SANDERS AVE.	OLD POPLAR RIDGE ROAD	KEN LANE	0.08	ASP	18	2
SANDERS AVE. W.	MARIE STREET	DEAD END	0.11	ASP	14	3
SANORIA LN.	JAYBIRD ROAD		0.05	ASP	24	1
SARAH WAY	CHRISTINE LANE		0.34	ASP	24	1
SAVANNAH DR.	LEEANN DRIVE	SLOP CREEK ROAD	0.34	ASP	17	3
SAWYERS RD.	PINE BROOKE ROAD	DEAD END		ASP	24	1
SCARLETT DR.	KIDWELL RIDGE ROAD	DEAD END	0.65	ASP	24	1
SCARLETT OAK DR.	STANSBERRY	CUL-DE-SAC	0.24		25	1
SCENIC LAKE CIR.	COPPER RIDGE ROAD	COPPER RIDGE ROAD	0.62	ASP	25 18	2
SCOTTIE CIR.	LOWE DRIVE	LOWE DRIVE	0.17	ASP		4
SEAGLE LN.	FISH HATCHERY ROAD	CUL-DE-SAC	0.19	ASP	12	4
SEAL-BROOKS RD.	SHIELDS FERRY ROAD	DEAD END	0.15	ASP	16	2
SEALS LN.	HERRON ROAD	RARITAN ROAD	0.08	ASP	18	
SECOND ST. N.	LUTHER PROFFIT ROAD	THREE SPRINGS ROAD	0.52	ASP	15	3
SECOND STER.	PLEASANT VIEW DRIVE	DEAD END	_ 0.06		22	2
SEQUOYAH DR.	OLD WITT ROAD	SOUTH CUMBERLAND STREET	0.68	ASP	24	1
	ESSEX LANE	PANTHER CREEK ROAD	1.38	ASP	24	1
SEVEN OAKS DR.	DUGGAN DRIVE	CUL-DE-SAC	0.24	ASP	24	4
SEVILLE RD.	SAN FRANCISCO DRIVE	DEAD END	0.06		18	2
SHADOW LN. SHADOW WOOD LN.	HICKORY SHADOW DRIVE	HICKORY VIEW DRIVE	0.36	ASP	24	1

....

HAMBLEN COUNTY
2018 ROAD LIST

						DIA CALTURA AND AND A DIA CONTRACTOR OF STATE
				SURFACE	SURFACE WIDTH	CLASS
ROAD	BEGINNING	ENDING	MIL	ASP	24	1
SHADOWLAND WAY	SHADOW WOOD LANE	CUL-DE-SAC	0.06 0.07	ASP	24	1
SHADOWWOOD	STONEHENGE	CUL-DE-SAC	0.07	ASP	20	2
SHADY GROVE RD.	WOOD DALE ROAD	DEAD END		ASP	20	1
SHANDEE LN.	ISAAC AVENUE	CUL-DE-SAC	0.26	ASP	14	3
SHANNON RD.	JAYBIRD ROAD	DEAD END	0.27	ASP	17	3
SHANNON'S LITTLE MTN.	JAYBIRD ROAD	JAYBIRD ROAD	0.85	ASP	18	2
SHARON CIR.	LOWE DRIVE	LOWE DRIVE	0.25	ASP	24	1
SHAVER DR.	11-E	BARBARA DRIVE	0.66		24 24	1
SHEILA CT.	BARBARA DRIVE	CUL-DE-SAC	0.13	ASP	24 24	1
SHIELDS FERRY RD.	SPOUT SPRINGS ROAD	DEAD END	0.35	ASP	24 23	2
SHINBONE RD.	SILVER CITY ROAD	CITY LIMITS	2.75	ASP	23 21	2
SHIRLEY LN	CASTAIN DRIVE	DEAD END	0.06	ASP		2
SIGMON ST.	CONRAD DRIVE	CHEROKEE DRIVE	0.08	ASP	20	2
SILVER FOX TRAIL	COTTON TAIL LANE	COLLINSON FORD ROAD	0.35	ASP	24	1
SILVER SKY LN.	WARRENSBURG ROAD	CUL-DE-SAC	0.17	ASP	24	3
SKEEN RD.	FERNWOOD CHURCH ROAD	DEAD END	0.39	BST	16	3
SKY HIGH CT.	SILVER SKY LANE	CUL-DE-SAC	0.08	ASP	24	1
SLOAT CIR.	LANE STREET	11-E	0.16	BST	16	3
SLOP CREEK RD:	SHINBONE ROAD	SILVER CITY	2.56	ASP	22	2
SMOKEY VIEW DR.	FOX DRIVE	BRADY DRIVE	0.14	ASP	17	-
SMOKY MOUNTAIN CT.	TURNER'S LANDING RD.	CUL-DE-SAC	0.11	ASP	24	1
SMYTH TRAIL	WARRENSBURG ROAD	DEAD END	0.59	ASP	11	4
SNOWFLAKE DR.	OAK DALE LANE	PAPERMILL DRIVE	0.13	ASP	16	3
SNYDER RD.	MORRIS BLVD.	LORINO PARK ROAD	0.25	ASP	19	2
SOLOMON RIDGE WAY	BOAT LAUNCH RD	HARBOR VIEW DR.	0.17	ASP	24	1
SOUTH POINTE DR.	WEST POINTE DRIVE	CUL-DE-SAC	0.14	ASP	24	1
SOUTH ST.	11E	OLD RUSSELLVILLE PIKE	0.06	ASP	14	3
SOUTHERN TER.		SOUTH CUMBERLAND	0.11	ASP	24	1
SOUTHFORK CIR.	SPENCER HALE ROAD	SPENCER HALE ROAD	1.22	ASP	22	2
SPANGLE RD.	MCBRIDE ROAD	DEAD END	1.15	ASP	20	2
SPANGLE RD. SPARKS LN.	HARRIS ROAD	ROY ROGERS DRIVE	0.16	BST	16	3
SPARTS LIN. SPENCER HALE RD.	SPRINGVALE ROAD	COUNTY LINE	4.06	ASP	23	2
	GULF STREET	DEAD END	0.04	ASP	16	3
SPITZER RD.	BOATMAN'S MOUNTAIN ROAD	HILL TRAIL	1.21	ASP	22	2
SPOUT SPRINGS RD.	OLD BRIGHT'S PIKE	OLD BRIGHT'S PIKE	0.45	ASP	24	1
SPRING CREEK RD.		ENKA HWY.	3.64	ASP	22	2
ST. PAUL RD.	NORTHVIEW DRIVE	CUL-DE-SAC	0.23	ASP	24	1
	11-E	COUNTY LINE	5.35	ASP	22	2
STAGECOACH RD.						

Return to Regular Calendar



			BUENCIT!	SURFACE	SURFACE	
ROAD	BEGINNING	ENDING	MIL	TYPE	WIDTH	Providence in the second s
STANDIFER LN.	CITY LIMITS	E SUNSET HILLS	0.11	ASP	16	3
STANDIFER LN. STANLEY RD.	PRATT ROAD	DEAD END	0.14	ASP	12	4
STANLET RD. STANSBERRY RD.	SLOP CREEK ROAD	DOVER ROAD	0.79	ASP	16	3
	SLOP CREEK ROAD	DOVER ROAD	1.10	ASP	21	2
STAPLETON RD.	SOUTH CUMBERLAND	PINE BROOK ROAD	1.23	ASP	14	3
STATEM GAP RD.	11-E	DEAD END	0.74	BST	14	2
STEADMAN RD.		CUL-DE-SAC	0.04	ASP	24	1
STONEBROOK LN.	GREENBRIAR ROAD	CUL-DE-SAC	0.29	ASP	24	1
STONEHENGE DR.	11-E		0.20	BST	18	2
STUBBLEFIELD ST.		CEDAR CREEK ROAD	0.88	ASP	20	2
STUFFEL RD.	FERNWOOD CHURCH ROAD	WITT ROAD	0.58	ASP	22	2
SUBLETT RD.		WARRENSBURG ROAD	1.04	ASP	24	1
SUGAR HOLLOW RD. E.		ST. RT. #160	1.16	ASP	22	2
SUGAR HOLLOW RD. S.	A.J. HWY.	RARITAN DRIVE	0.05	ASP	18	2
SUGAR MAPLE ST.	HERRON DRIVE	CUL-DE-SAC	0.50	ASP	24	1
SUGARWOOD DR.	GREENBRIAR ROAD	SULPHUR SPRINGS ROAD	0.08	ASP	12	4
SULPHUR LN.	N. COFFEY ROAD	OLD WITT ROAD	2.56	ASP	25	1
SULPHUR SPRINGS RD.	ST. RT. #160	JOHN HENRY ROAD	0.08	BST	12	4
SUN ST. E.	11-E	CUL-DE-SAC	0.10	ASP	24	1
SUNFLOWER CT.		PORTRUM DRIVE	0.23	ASP	24	1
SUSONG DR.	CHEROKEE DRIVE	CUL-DE-SAC	0.25	ASP	24	1
SUSSEX LN.	ACORN DRIVE	CUL-DE-SAC CUL-DE-SAC	0.26	ASP	24	1
SWEETBRIAR DR.	GREENBRIAR ROAD	DEAD END	0.38	ASP	18	2
SYKES RD.	WYLIE MILLER ROAD	KINGSWOOD DRIVE	0.00	ASP	20	2
TAGEN LN.	EAGLE TRAIL		1.11	ASP	18	2
TALLEY CHAPEL PK.	FALL CREEK ROAD	THREE SPRINGS ROAD	1.11	ASP	24	- 1
TALLEY RD.	BETHEL ROAD	SPRINGVALE ROAD	0.06	ASP	24	1
TALON COURT	POINTE DRIVE	CUL-DE-SAC		ASP	24 15	3
TANASI TRAIL	TOMAHAWK HILL		0.30	ASP	20	2
TARR RD.	HULLS MILL ROAD	COUNTY LINE	0.36	ASP	16	3
TASHA CIR.	BRIARWOOD DRIVE	CUL-DE-SAC	0.06		22	2
TAYLOR RD.	KIDWELL RIDGE ROAD	DEAD END	0.19	ASP	22	<u>~</u> 1
TAZEWELL CIR.	PEACE DRIVE	CUL-DE-SAC	0.05	ASP	24	1 1 · · · ·
TENNESSEE HILLS DR.	CENTRAL CHURCH ROAD	CENTRAL CHURCH ROAD	0,27	ASP		2
TERANCE CIR.	WOODWIND COURT	WOODWIND COURT	0.12	ASP	20	2
TERRELL CIR.	LEIA DRIVE	CUL-DE-SAC	0.04	ASP	22	
TERRI ST.	PRISCILLA STREET	KIDWELL RIDGE ROAD	0.14	ASP	18	2
THIRD ST. N.	GIDEON ROAD	THREE SPRINGS ROAD	0.39	ASP	16	3
THOMAS DR.	SHIELDS FERRY ROAD	DEAD END	0.22	ASP	18	2

			LENGTH	SURFACE	SURFACE	CLASS
ROAD	BEGINNING	ENDING	MI	ASP	20	2
THOMASON LN.	11-E	PINKNEY CIRCLE	0.08	ASP	20	1
THOMPSIE DR.	HARVEY DRIVE	MARY STREET	0.38	ASP	24	2
THOMPSON CREEK RD.	CITY LIMITS	FISH HATCHERY ROAD	2.21	ASP	20	1
THREE SPRINGS RD.	RUSSELLVILLE PIKE	COUNTY LINE	5.48	ASP	24	1
TIMBERCREEK LN.	PINE BARREN DRIVE	CUL-DE-SAC	0.13	ASP	24	1
TIMBERCREST DR.	MACEDONIA ROAD	CUL-DE-SAC	0.87		28 18	2
TIMOTHY RD.	BOAT DOCK ROAD	WITHERS CIRCLE	0.08	ASP	18	2
TINA CIR.	LAKESHORE ROAD	DEAD END	0.16	ASP	18	2
TITUS DR.	WITHERS CIRCLE	DEAD END	0.05	ASP		2
TOM TREECE RD.	BOATMAN'S MOUNTAIN ROAD	CHEROKEE DRIVE	1.25	ASP	20	2
TOMAHAWK HILL	TANASI TRAIL	DEAD END	0.13	ASP	15	3 3
TONI AVE.	ELLAREE DRIVE	DEAD END	0.07	ASP	14	3
TORNADO TRAIL	ENKA HWY.	DEAD END	0.79	ASP	24	1
TRACY ST.	HORNER DRIVE	CUL-DE-SAC	0.04	ASP	24	1
TRAVIS RD.	LEBANON CHURCH ROAD	PRATT ROAD	0.36	ASP	15	3
TRETOWER CT.	WELLINGTON BLVD.	CUL-DE-SAC	0.03	ASP	24	1
TURLEY BRIDGE RD.	CHEROKEE DRIVE	CHEROKEE DRIVE	1.53	ASP	16	3
TURLEY MILL RD.	CHEROKEE DRIVE	CUL-DE-SAC	0.67	ASP	15	3
TURNER ST.		COPPER RIDGE ROAD	0.06	ASP	23	2
TURNER'S LANDING RD.	TALLEY CHAPEL PIKE	CUL-DE-SAC	0.97	ASP	24	1
TURNER'S POND TRAIL	TURNER'S LANDING RD.	CUL-DE-SAC	0.26	ASP	24	1
/	DEARING ROAD	COUNTY LINE	0.10	ASP	14	3
TWIN OAKS LN.	FISH HATCHERY ROAD	WARRENSBURG ROAD	2.77	ASP	22	2
UNION GROVE RD.	POPLAR SPRINGS ROAD	DEAD END	0.10	ASP	20	2
VALE DR.	PUPLAR SPRINGS ROAD	DR. MARTIN LUTHER KING JR.				
	MAPLE VALLEY	PKWY.	0.91	ASP	24	1
VALLET HOME ROAD	N, 2ND ST.	VAUGHN DR.	0.41	ASP	15	3
	GRAZELAND DRIVE	VENNIE CIRCLE	0.25	ASP	24	1
	STAGECOACH ROAD	DEAD END	0.07	ASP	14	3
VICTOR LN.	WALDO DRIVE	DEAD END	0.07	ASP	18	2
VINE RD.	DAVY CROCKETT PKWY.	SPENCER HALE	0.34	ASP	20	2
VINEYARD RD.	SUGAR HOLLOW ROAD	DEAD END	0.09	BST	18	2
VIRGIE RD	OLD KENTUCKY ROAD	DEAD END	0.19	ASP	18	2
VOLUNTEER DR.		DEAD END	0.30	ASP	16	3
WADDELL DR.	ST. PAUL ROAD	DEAD END	0.09	ASP	12	4
WAGON RD.		VINE ROAD	0.18	ASP	18	2
WALDO DR.		BENTON ROAD	0.35	BST	24	1
WALL ST.		CUL-DE-SAC	0.11	ASP	24	1
WALNUT HILL DR.	SHADOW WOOD LANE	00-00-000	0.71			

Return to Regular Calendar

HAMBLEN COUNTY								
2018 ROAD LIST								

	2018 KOAD LISI								
		ENDING	LENGTH. MI	SURFACE	SURFACE WIDTH	CLAS			
ROAD	BEGINNING	DEAD END	0.08	ASP	18	2			
WANDA DR.		LESLIE DRIVE	0.18	ASP	21	2			
WANDA TER.	HENRIETTA DRIVE	MOUNTAIN ROAD	5.75	ASP	24	1			
WARRENSBURG RD.	11-E		0.06	ASP	24	1			
WARWICK CT.	WELLINGTON BLVD.	CUL-DE-SAC	0.34	ASP	24	1			
WATER'S EDGE DR.	BRIGHT'S PIKE		0.66	ASP	24	2			
WATKINS CHAPEL RD.	OLD WITT ROAD	SOUTH CUMBERLAND	0.86	ASP	14	3			
WAYNE JOHNSON RD.	BETHESDA ROAD		0.05	ASP	24	1			
WEATHERBY CT.	REMMINGTON DRIVE	CUL-DE-SAC		ASP	16	3			
WEBB DR.	SPRINGVALE ROAD	DEAD END	0.08	ASP	24	1			
WEESNER ST.	E. BRENTWOOD DRIVE	CUL-DE-SAC	0.03		24	2			
WELCH DR.	BEACON ROAD	DOGWOOD LANE	0.25	ASP					
WELLINGTON BLVD.	KIDWELLS RIDGE ROAD	CUL-DE-SAC	0.38	ASP	24	2			
WELLS RD.	LEBANON CHURCH	GREENBRIAR ROAD	0.58	ASP	20	2			
WENDY CIR.	MURRELL ROAD	CUL-DE-SAC	0.11	ASP	26	1			
WENTWORTH SQ.	WESTOVER PLACE	CUL-DE-SAC	0.05	ASP	24	1			
WEST POINTE DR.	TARR ROAD	CUL-DE-SAC	0.65	ASP	24	1			
WESTGATE CIR.	BRITTON DRIVE	BRITTON DRIVE	0.63	ASP	24	1			
WESTOVER PL	STAPLETON	CUL-DE-SAC	0.33	ASP	24	1			
WHETSEL RD.	SILVER CITY	STAGECOACH ROAD	1.18	ASP	18	2			
WHIPPOORWILL DR.	RONALD DRIVE	JERRY DRIVE	0.74	ASP	22	2			
WHITE HORN CREEK RD.	STAGECOACH	DEAD END	1.09	ASP	12	4			
WHITE OAK CHURCH RD.	HARDY ROAD	DEAD END	0.17	ASP	20	2			
WHITE OAK GROVE RD.	HARDY ROAD	FERNWOOD CHURCH ROAD	1.11	ASP	24	1			
WHITE PINE DR. N.	OLD WHITE PINE	COUNTY LINE	0.54	ASP	24	1			
WHITECLIFF ST.	YORKSHIRE LANE	CUL-DE-SAC	0.50	ASP	24	1			
	11-E	ST. CLAIR ROAD	1.17	ASP	24	1			
	MUSICK ROAD	CUL-DE-SAC	0.08	ASP	13	4			
	STAGECOACH ROAD	BEACON LIGHT	1.10	ASP	22	1			
WILBURN RD.	BROOKDELL DRIVE	CUL-DE-SAC	0.04	ASP	24				
WILD CHERRY LN.	RINES ROAD	CUL-DE-SAC	0.51	ASP	24				
WILDERNESS DR.	KIDWELL RIDGE ROAD	CUL-DE-SAC	0.67	ASP	24				
WILLOW WAY		ENKA HWY.	1.44	ASP	20	:			
WILSON-HALE RD.	BIG ORANGE DRIVE	BARDING DRIVE	0.54	ASP	24	•			
WIN VUE DR.		CUL-DE-SAC	0.10	ASP	24				
WINCHESTER AVE.		CUL-DE-SAC	0.40	ASP	24				
WIND CHASE DR.		CUL-DE-SAC	0.23	ASP	24				
WIND CIR.	NORTHWIND DRIVE	MURRELL ROAD	0.44	ASP	24				
WIND CREST DR.	CAMERON ROAD	CUL-DE-SAC	0.22	ASP	24				
WINDFIELD DR.	STANSBERRY RD.		V.22		<b>_</b> ·				

HAMBLENCOUNTY
2018 ROAD LIST

			LENGTH	SURFACE	SURFACE	
	BEGINNING	ENDING	MI	TYPE	WIDTH	CLASS
ROAD	BRITTON DRIVE	CUL-DE-SAC	0.11	ASP	20	2
	STAPLETON ROAD	CUL-DE-SAC	0.10	ASP	24	1
	SPENCER HALE ROAD	CUL-DE-SAC	0.19	ASP	12	4
WINDSONG LN.	CARROLL ROAD	DEAD END	0.10	ASP	26	1
WINDSOR RD.	ALLEN ROAD	FRANK HODGE ROAD	0.68	ASP	18	2
WINDY COVE LN.	SHINBONE	CUL-DE-SAC	0.13	ASP	24	1
WINESAP WAY	BENT CREEK ROAD	DEAD END	0.33	BST	18	2
WISECARVER RD.	CARNATION DRIVE	CUL-DE-SAC	0.28	ASP	24	1
WISTERIA DR.	CEDAR HILL ROAD	CEDAR HILL ROAD	0.45	ASP	17	3
WITHERS CIR.		DEHART DRIVE	0.27	ASP	18	2
WITT ACRES CIR.	OLD WITT ROAD	COUNTY LINE	1.22	ASP	18	2
WITT RD.	SPENCER HALE	DEAD END	0.13	ASP	20	2
WITT VIEW DR.	FLGERLOTTE LANE	ELGERLOTTE LANE	0.11	ASP	10	4
WOODCHUCK DELL	COLLINSON FORD ROAD	COLLINSON FORD ROAD	0.98	ASP	22	2
WOODDALE RD.	HILL TRAIL DRIVE	LAKEWOOD DRIVE	0.27	ASP	20	2
WOODDAWN DR.		BROCKLAND DRIVE	0.33	ASP	26	1
WOODHAVEN DR.		11-E	0.15	ASP	18	2
WOODS DR.		CUL-DE-SAC	0.12	ASP	24	1
WOODWAY DR.		CUL-DE-SAC	0.13	ASP	20	2
WOODWIND DR:		SYKES ROAD	0.42	ASP	22	2
WYLIE MILLER RD.	SULPHUR SPRINGS	KIDWELL RIDGE ROAD	0.21	ASP	22	2
WYNN ST.		BROCKLAND DRIVE	0.08	ASP	26	1
YALE DR.	DANBURY DRIVE	CUL-DE-SAC	0.08	ASP	22	2
YELLOW BRICK RD.	DOGWOOD LANE	COUNTY LINE	0.53	ASP	16	3
YORK QUILLEN RD.	STAGECOACH ROAD	CUL-DE-SAC	0.10	ASP	24	1
YORKSHIRE LN.	DOVER ROAD	MEEK STREET	0.07	ASP	24	1
YOUNG AVE.	MARIE STREET	WEEK STREET	0.07			

TOTAL LENGTH 402.67

### Surplus Items from Sheriff's Department

Motion by Tim Goins, seconded by Doe Jarvis to approve the surplus of

Items from the Sheriff's Department as listed.

•Damaged Wooden Desks: Total 3

•Damaged Steel Desks: Total 7

•Metal Gun Boxes: Total 2

•Old Car Seats: Total 10 (7 Full Seats; 3 Partial Seats)

•Crown Vic Spare Tires: Total 5 (#026640-P225/60R16-97V; #027611-P235/55R17-98W; #027611-P235/55R17-98W; #\_\_\_-P225/60R18-99W; #029303-P235/55R17-98W)

•Crown Vic Push Bars: Total 13 (2 Large #12053336; #04053336); (11 Small - no serial numbers found)

**•**Partition Hardware & Accessories

•Partition Dividers: Total 28 (#1069; #unknown; #1064; #1065; #2145; #1551; #1059; #2143; #1552; #1058; #1062; #1067; #2146; #2149; #unknown; #2147; #1944; #unknown; #2150; #1883; #1057; #1061; #unknown; #1056; #1554; #1066; #2091; #unknown)

•Light Bar Mounts: Total 15 (no serial numbers on the light bars)

•Light Bars: Total 12 (Oldest Style #245018; #245014; #245013; #245027; #245023; #245026; #249675; #245010; #245021; #284304; #245019; #245024

•Light Bars: Total 4 (Newer Style #00764-Damaged; #2122; #2121; #unknown)

•Light Bars: Total 1 (Newest Style #210001)

•Kustom signals Car Camera Boxes: Total 9 (#1915; #1669; #1811; #1861; #09360; #1862; #1580; #1618; #1672)

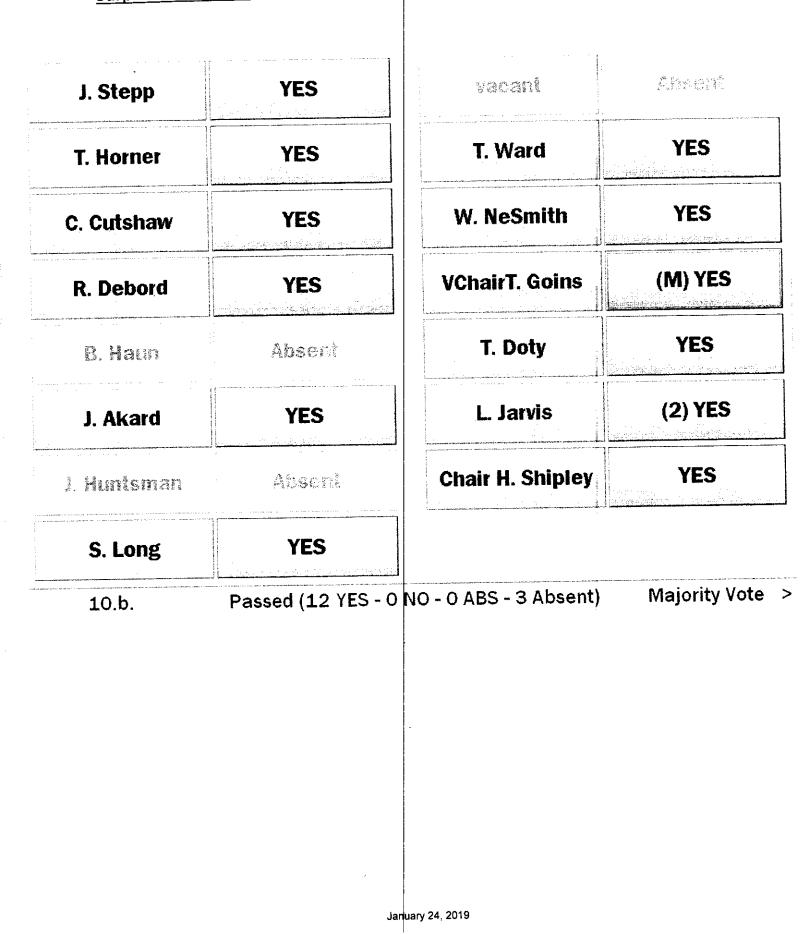
•Camera/Light Bar Wiring

•MPH Radar Units: Total 2

•Car Consoles & Accessories

•Gun Racks: Total 5

### Surplus Items from Sheriff's Department



### Old White House Inventory List Taken on the 8<sup>th</sup> of January 2019 Camera #1964

Damaged Wooden Desks: Ð Total: 3 Damaged Steel Desks: Ð Total: 7 Metal Gun Boxes: 0 Total: 2 Old Car Seats: O Full seat/ Total: 7 Partial seat/ Total: 3 All seats- Total: 10 Crown Vic Spare Tires: 0 #026640-P225/60R16-97V #027611-P235/55R17-98W #027611-P235/55R17-98W -P225/60R18-99W # #029303-P235/55R17-98W Total: 5 Crown Vic Push Bars: O (Large) #12053336 #04053336 Total: 2 (Small) (no serial numbers found on small push bars) Total: 11 Push Bar Final Total: 13 Partition Hardware & Accessories O

Partition/ Dividers: #1069 #unknown #1064 #1065 #2145 #1551 #1059 #2143 #1552 #1058 #1062 #1067 #2146 #2149 #unknown #2147 #1944 #unknown #2150 #1883 #1057 #1061 #unknown #1056 #1554 #1066 #2091

#2091 #unknown Total: 28

Description Light Bar Mounts:

(no serial numbers on the light bars) Total: 15

Ø

- Light Bars- (Oldest Style): O #245018 #245014 #245013 #245027 #245023 #245026 #249675 #245010 #245021 #284304 #245019 #245024 Total: 12 Light Bars- (Newer Style): 0
- Light Bars- (Newer Style): #00764- Damaged #2122 #2121 #unknown Total: 4
- Light Bars- (Newest Style):
   #210001
   Total: 1

Light Bar Final Total For All Styles: 17

Kustom signals Car Camera Boxes:

#1915 #1669 #1811 #1861 #09360 #1862 #1580 #1618 #1672 Total: 9

- Camera/ Light Bar Wiring
- MPH Radar Units:

Total: 2

- Car Consoles & Accessories:
- Gun Racks: (Pictured) Total: 5

ſ

#### **County Mayor Executive Assistant Search**

Motion by Thomas Doty, seconded by Doe Jarvis to give Mayor Brittain the

Authority to offer a starting compensation package above the midpoint of the salary range for the Executive Assistant position in County Mayor's Office.

Voting For:

Jeff Akard Chris Cutshaw Howard Shipley Randy DeBord Jim Stepp Thomas Doty Taylor Ward Tim Goins Tim Horner

Voting Against:

Doe Jarvis Scotty Long Wayne NeSmith

Absent: Bobby Haun Joe Huntsman

Motion Passed.

**11.a**.



January 9, 2019

To: Personnel Committee Hamblen County Commission

From: Bill Brittain, Hamblen County Mayor

Re: Starting Pay for County Mayor's Executive Assistant

The County Mayor's office has begun the search to fill the Executive Assistant's position following the resignation of Cindy Dibb effective January 31st.

The County's pay plan requires the County Commission to approve starting pay for a position that exceeds the mid-point of the salary scale for that position. The mid-point of the salary scale for this County Mayor's executive assistant is \$31,995.

I am requesting that the Commission give me the flexibility to offer the successful candidate for the job an annual salary that exceeds the midpoint for skill level 7 of the pay plan.

The job description and a list of job duties are attached.

Bill Brittain, County Muyor 511 West Second North Street • Morristown, TN 37814 • office. 423.586.1931 • fax. 423.585.4699

193

### **County Mayor Executive Assistant**

#### Nature of Work

This is a very responsible administrative work providing assistance to the County Mayor in a variety of matters and assisting with the coordination of County Commission activities and related functions for Hamblen County. Activities associated with the job include coordinating and scheduling all County Commission and related committee meetings and ensuring the availability of space, running public notices and preparing agendas for County Commission and committee meetings and ensuring they are distributed in a timely manner, and receiving, logging and distributing videos of County Commission meetings. Additional activities include preparing correspondence, resolutions and proclamations, maintaining files of correspondence for the County Mayor and interacting with numerous county offices, local boards and agencies, and councils to provide information and assistance. Job related duties require considerable experience performing administrative functions and working with the public preferably in a governmental setting, strong organizational, interpersonal and decision making skills, dedicated attention to detail and considerable knowledge  $\oint f$  county government departments, fees offices and related functions. Job performance is evaluated by the County Mayor through review of the organization and coordination of office functions, efficiency and thoroughness of administrative duties, level of administrative support provided for the Mayor's office, organizational and decision making skills and ability to work successfully with local officials, co-workers and the public.

#### **Illustrative Examples of Work**

-Schedules and coordinates meetings for the County Mayor including scheduling dates, making the necessary accommodations, providing refreshments when necessary, etc.

-Coordinates and schedules all County Commission and related committee meetings, ensures the availability of space, sets up and takes down required podiums, easels, audio visual aids, etc.

-Gather and maintains contact information for County Commissioners and updates as necessary. -Prepares materials and documents for monthly meetings including regularly scheduled committee meetings.

-Runs public notices and prepares agendas for County Commission and committee meetings and ensures they are distributed in a timely manner.

-Receives, logs and distributes videos of County Commission meetings.

-Assists Commissioners with questions and other issues and maintains and updates electronic tablets as needed.

-Assists with the development, oversight and coordination of the County website including all departments and offices webpages.

-Oversees requests for open records.

-Meeting and Event Planning.

-Ensures the proper storage, security and distribution of payroll and Accounts Payable checks. -Maintains roster of terms of boards and commission members.

-Maintains public official bonds for elected officials, processes through the county commission as necessary and files according to statute.

-Prepares correspondence, resolutions and proclamations and maintains files of correspondence for the County Mayor.

-Attends County Commission Committee meetings, records and distributes the minutes and maintains files of all County Commission proceedings.

-Receipts money when received via the mail or in person, creates a deposit and maintains a receipt log and receipt paperwork

-Prepares materials for public presentations, ribbon cuttings and other public events, orders flowers for funerals and assists with other public relations activities.

-Answers the telephone and greets visitors to the County Mayor's office.

-Interacts with numerous county offices, local boards and agencies, and councils to provide information and assistance.

-Assists County Officials with making travel arrangements, reservations, etc. for out of town meetings.

-Performs related duties as required.

#### **Necessary Requirements of Work**

Graduation from an accredited four year high school, (Associates Degree preferred) supplemented with additional training in office administration, business administration or related field; considerable administrative experience working in the public sector with multiple work demands; strong organizational, interpersonal and decision making skills; considerable knowledge of county government operations and functions or any equivalent combination of education and/or experience to provide the following knowledge, abilities and skills:

-Considerable knowledge of county government offices, functions, interactions and responsibilities.

-Considerable knowledge of county procurement and purchasing procedures.

-Considerable knowledge of contemporary office administration and organization.

-Considerable knowledge of commonly accepted grammatical form and practice utilized for correspondence, memoranda, reports, etc.

-Considerable knowledge of computer hardware components and software programs including data base management, word processing and spreadsheet applications.

-Considerable knowledge of commonly accepted office protocol, practices and etiquette.

-Considerable knowledge of County Commission operations including the compiling and preparation of minutes, committee structure(s), rules of order, etc.

-Ability to effectively plan and organize meetings and other county functions.

-Ability to effectively prioritize daily, weekly and monthly activities and meet multiple job demands in accordance with established deadlines and reporting requirements.

- 2 -

-Ability to interact effectively and maintain a high degree of professionalism when dealing with local officials, co-workers and the public and establish and maintain effective working relationships.

-Ability to apply appropriate levels of discretion when dealing with sensitive and/or confidential information.

-Ability to deal with detailed and complex information in a consistently accurate and thorough manner.

-Ability to consistently make appropriate job related decisions within existing guidelines and regulations.

-Ability to maintain adequate stocks of supplies and inventory to support the County Mayor's office functions.

-Skill in the use of computer hardware components and software programs including word processing, data base management and spreadsheets applications.

#### **Necessary Special Requirement**

-Must be a Notary Public at Large.

#### **Physical Requirements**

- This is sedentary work requiring the exertion of up to 10 pounds of force occasionally and a negligible amount of force frequently or constantly to move objects
- > Work requires reaching, standing, walking, and arm and hand dexterity
- Vocal communication is required for expressing or exchanging ideas by means of the spoken word
- > Hearing is required to perceive information at normal spoken word levels
- Visual acuity is required for depth perception, color perception, preparing and analyzing written or computer data, operation of motor vehicles or equipment, determining the accuracy and thoroughness or work, and observing surroundings and activities
- > The worker is subject to inside and outside environmental conditions

Hamblen County Government FLSA – Non - Exempt 01/09/2019

- 3 -

Thereupon the meeting adjourned at 6:15 p.m

.